

Airspace Classification Review: Visualisations depicting controlled airspace and its use

Northern UK - Summer 2019

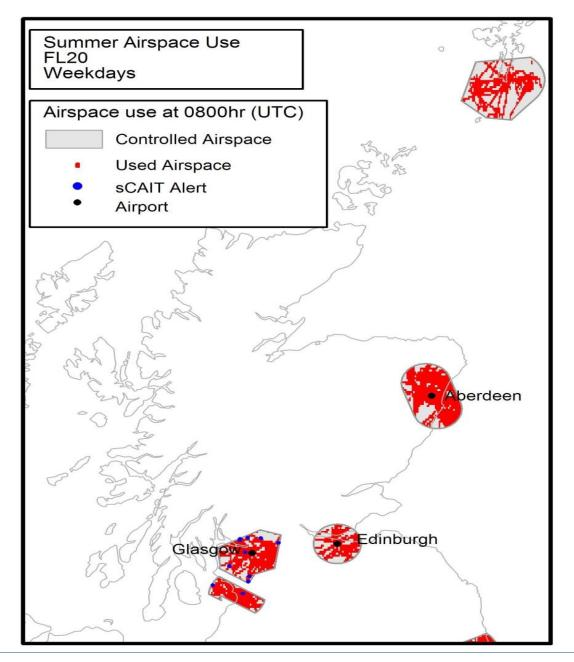
Weekdays

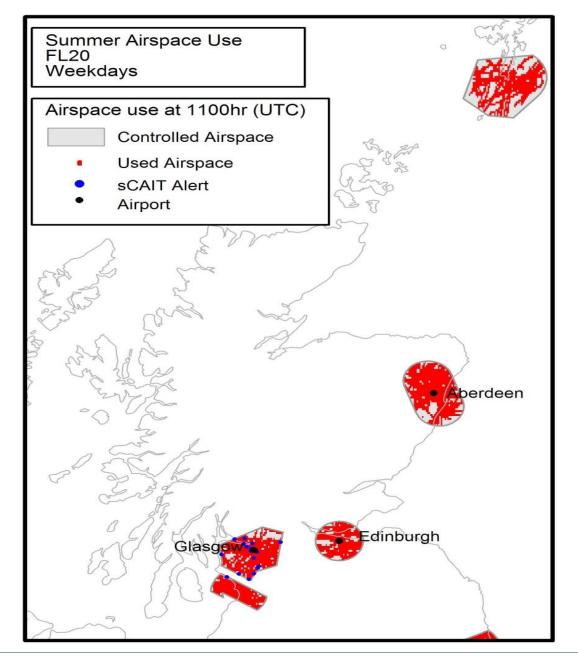
How to use the visualisation images

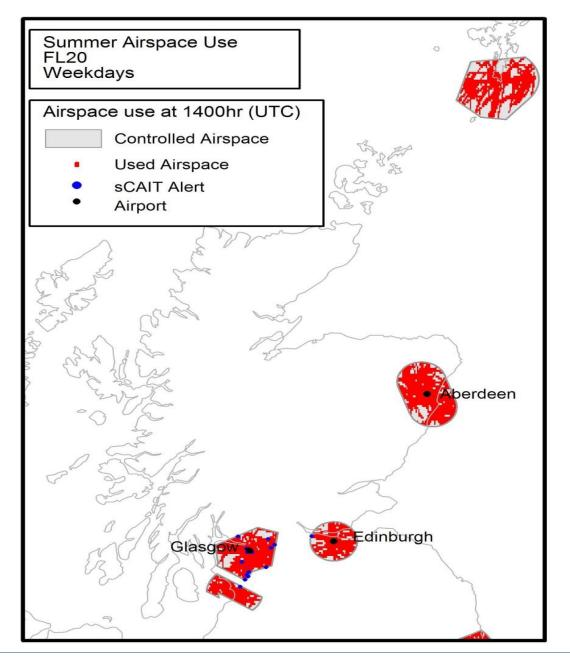


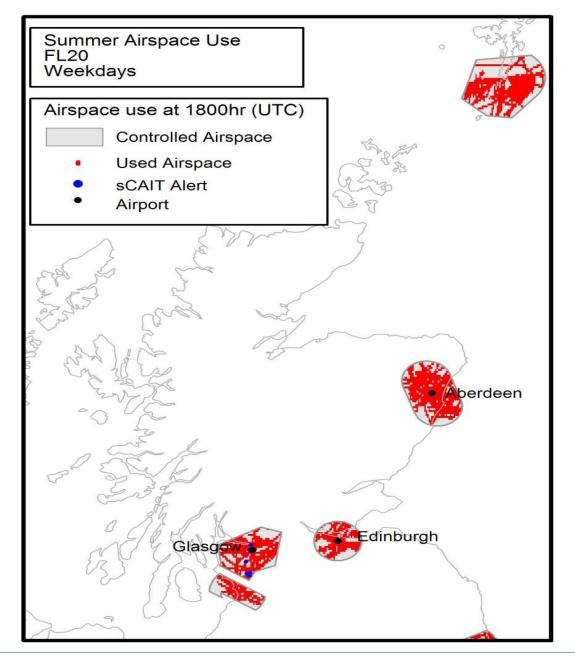
The following images have been provided by NATS and show how airspace is being used by region, flight level (FL) and at specified time slots during the summer and winter. The images depict all airspace activity over a three-month period within the identified parameters. The key below describes the different types of activity shown.

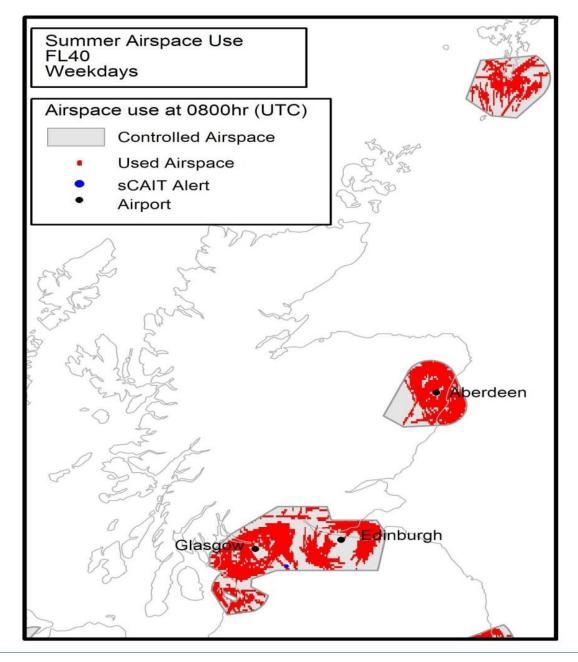
- Controlled Airspace: includes all classes of airspace at the specified flight level
- Radar Data / Airspace Use: indicates where aircraft using the controlled airspace have flown according to stored radar data. This includes where aircraft have flown on designed routes (such as SIDs and STARs) and also where aircraft have flown in response to air traffic control direction. The tracks shown are the combined ground tracks of arriving/ departing/ transiting air traffic over the period. This does include repeat traffic over the same ground track e.g. where repeat flights happen daily.
- **sCAIT Alert:** indicates where one or more Controlled Airspace Infringements (aircraft entering airspace where they were not cleared by air traffic control to do so) have been reported during the three month period analysed
- Airport: indicates the location of the airport

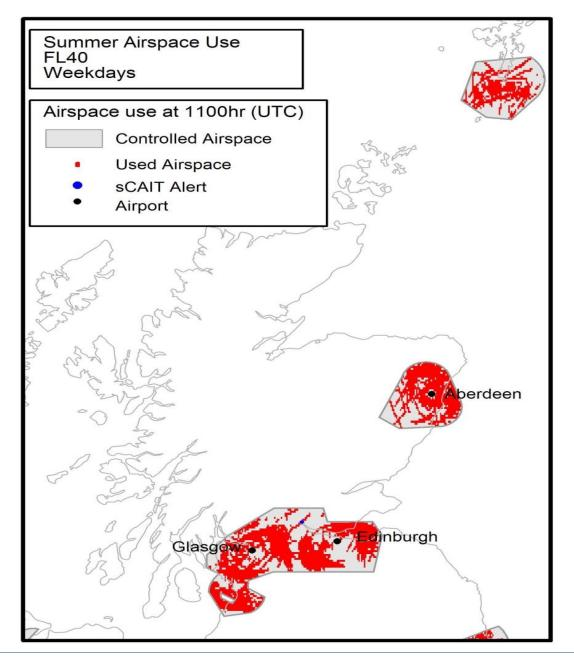


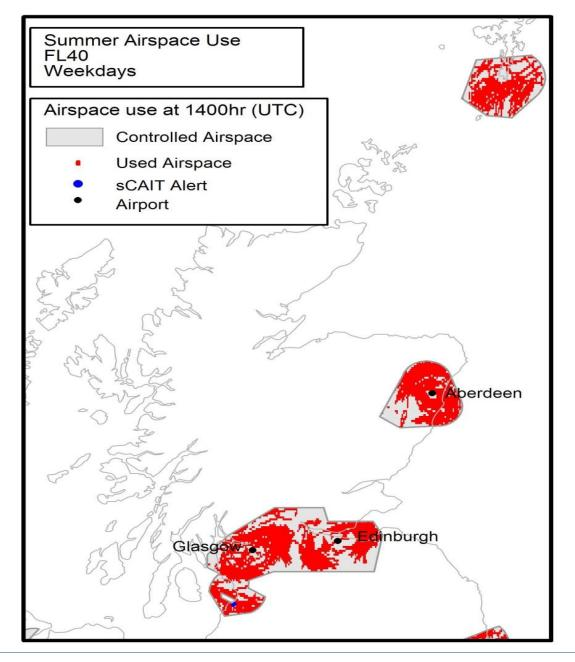


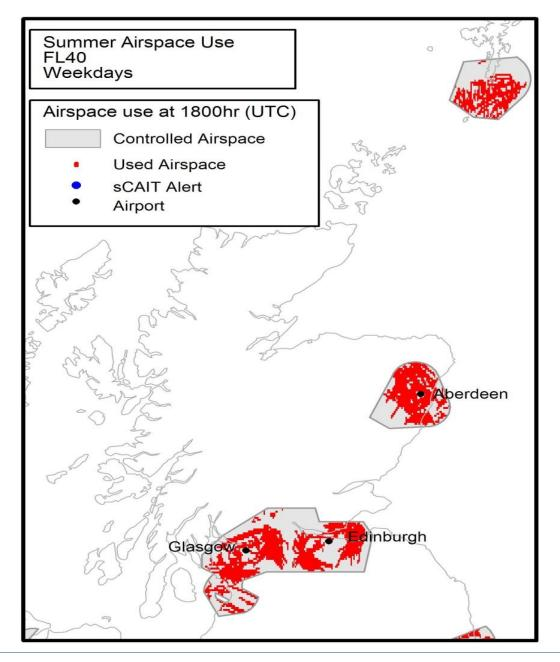


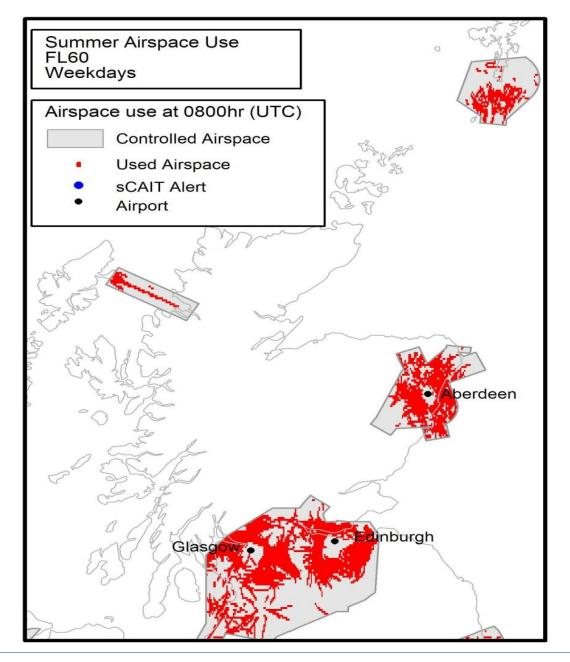


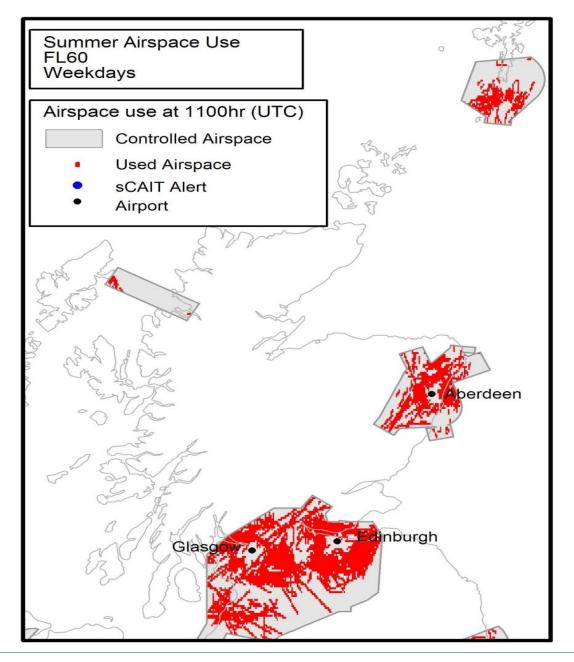


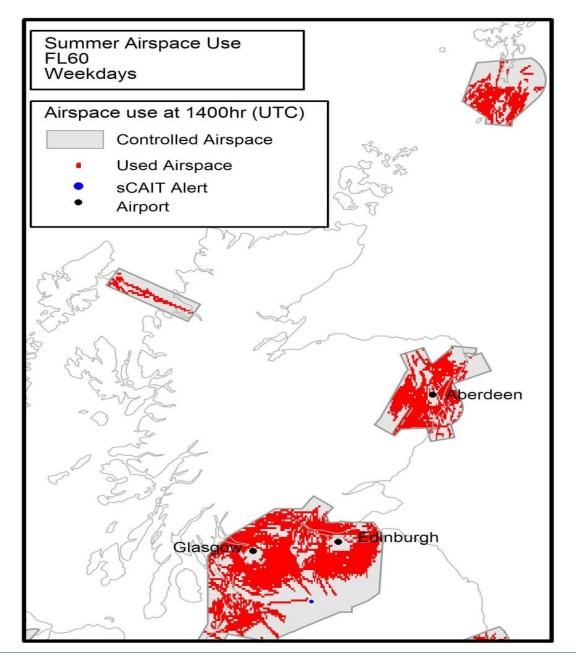


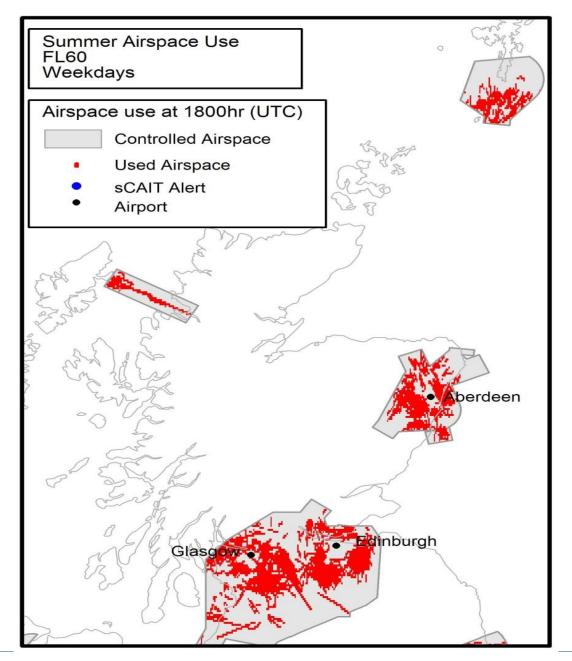


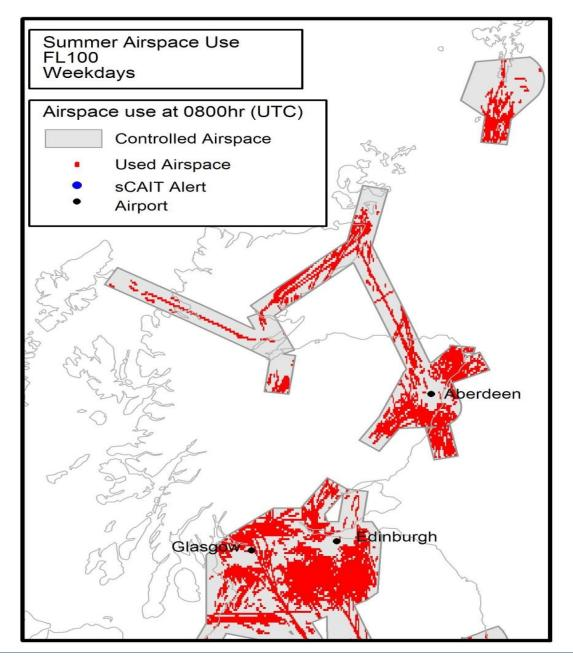


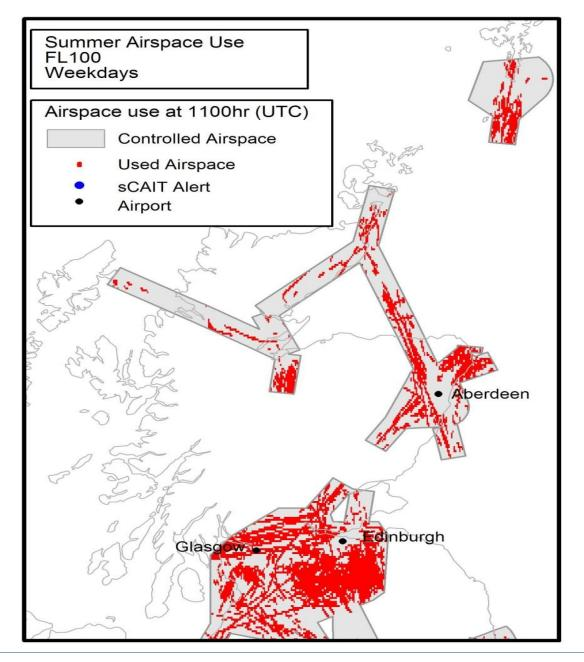


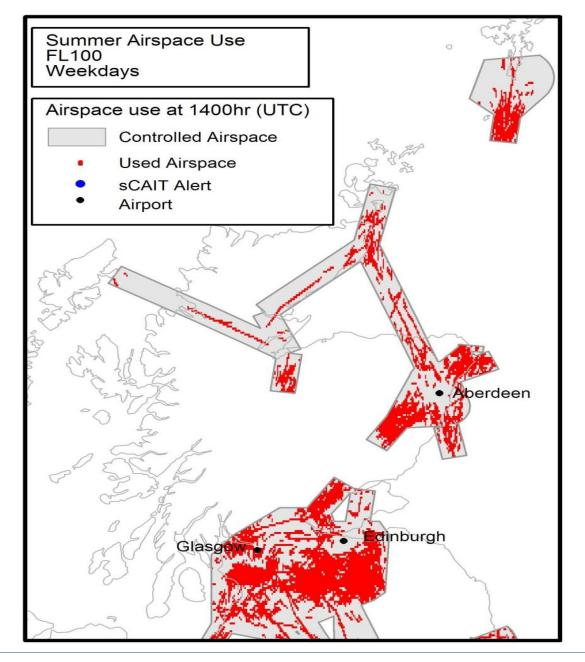


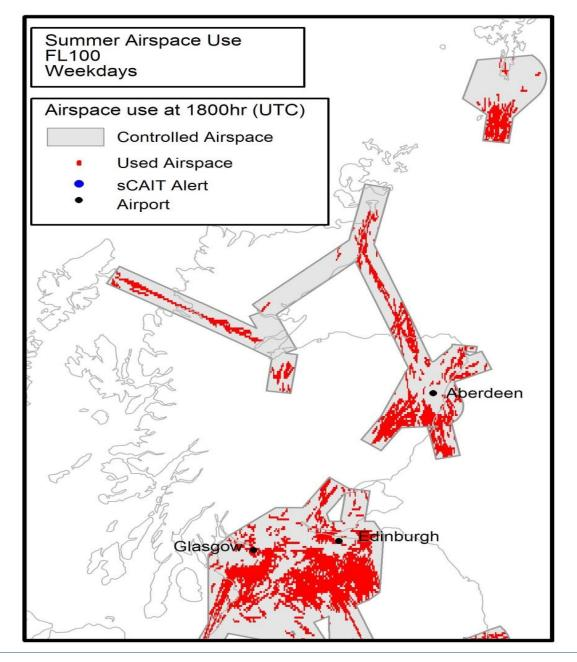














Airspace Classification Review: Visualisations depicting controlled airspace and its use

Northern UK - Summer 2019

Weekends

How to use the visualisation images



The following images have been provided by NATS and show how airspace is being used by region, flight level (FL) and at specified time slots during the summer and winter. The images depict all airspace activity over a three-month period within the identified parameters. The key below describes the different types of activity shown.

- Controlled Airspace: includes all classes of airspace at the specified flight level
- Radar Data / Airspace Use: indicates where aircraft using the controlled airspace have flown according to stored radar data. This includes where aircraft have flown on designed routes (such as SIDs and STARs) and also where aircraft have flown in response to air traffic control direction. The tracks shown are the combined ground tracks of arriving/ departing/ transiting air traffic over the period. This does include repeat traffic over the same ground track e.g. where repeat flights happen daily.
- **sCAIT Alert:** indicates where one or more Controlled Airspace Infringements (aircraft entering airspace where they were not cleared by air traffic control to do so) have been reported during the three month period analysed
- Airport: indicates the location of the airport

