

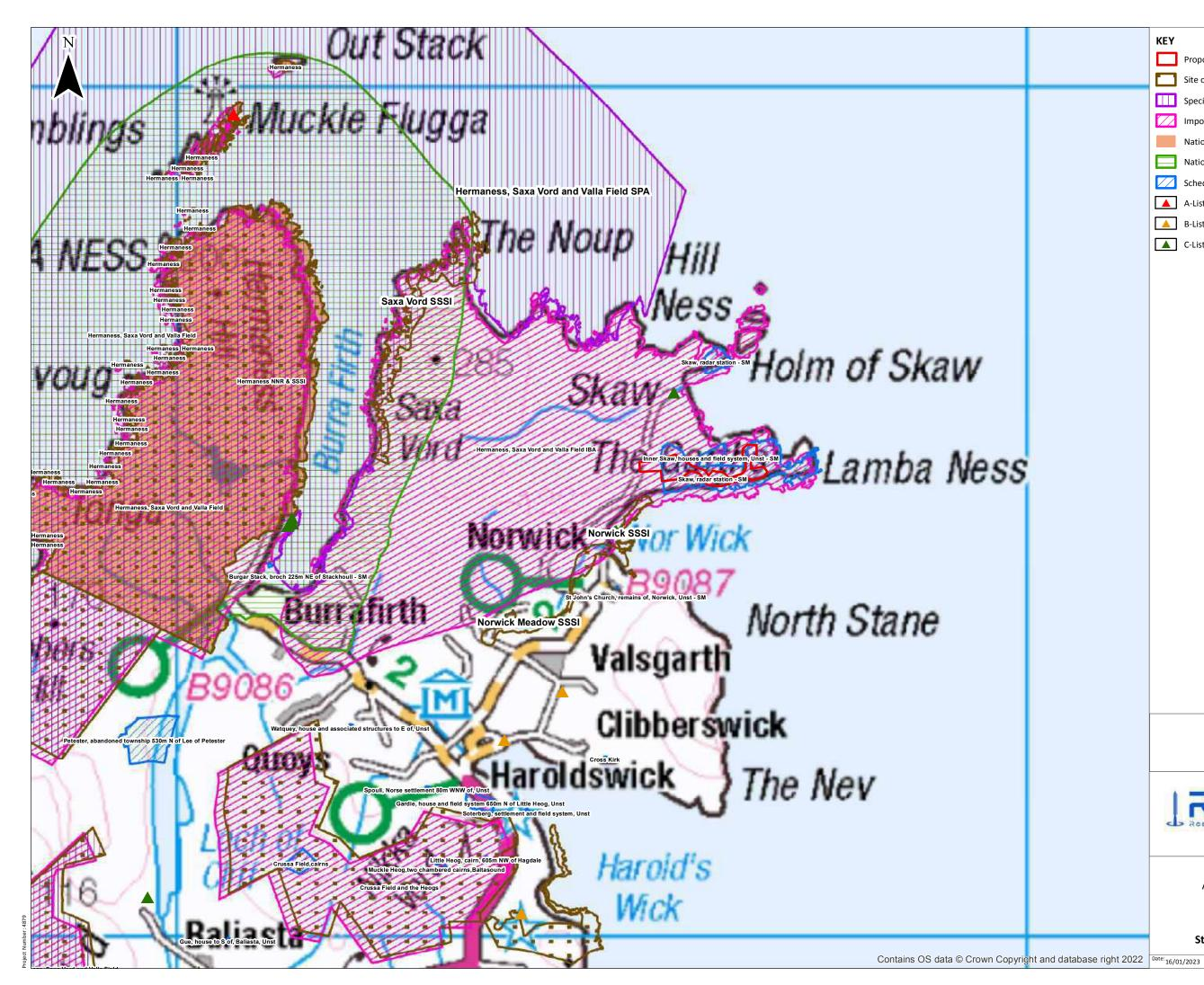
# **Volume III AEE Drawings**






# Chapter 1 Drawing 1.1 Statutory Environmental Designations



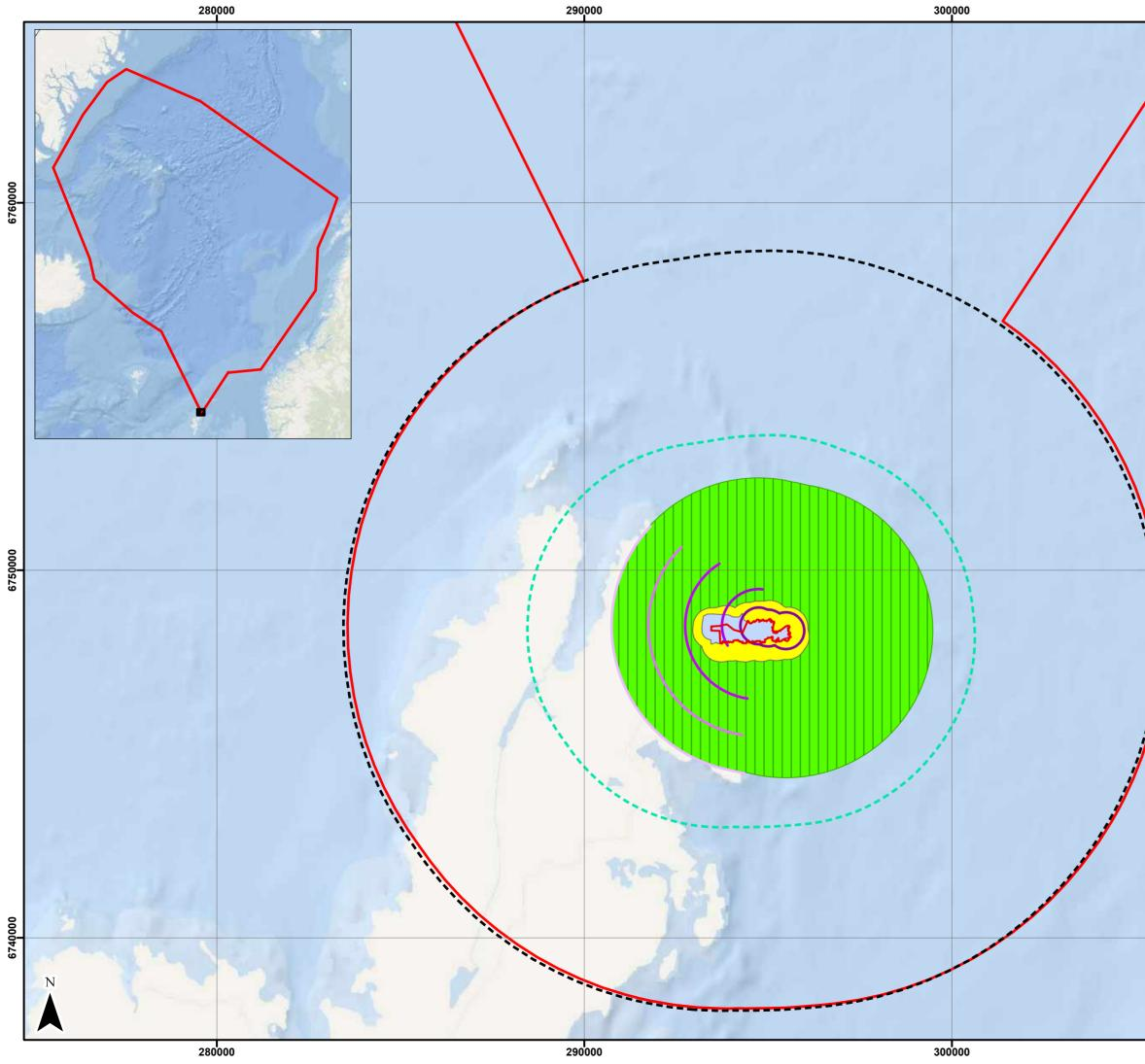






# Chapter 2 Drawing 2.1 Study Areas within the Environmental Zone of Influence





Service Layer Credits: World Ocean Base: OceanWise, Esri, Garmin, NaturalVue

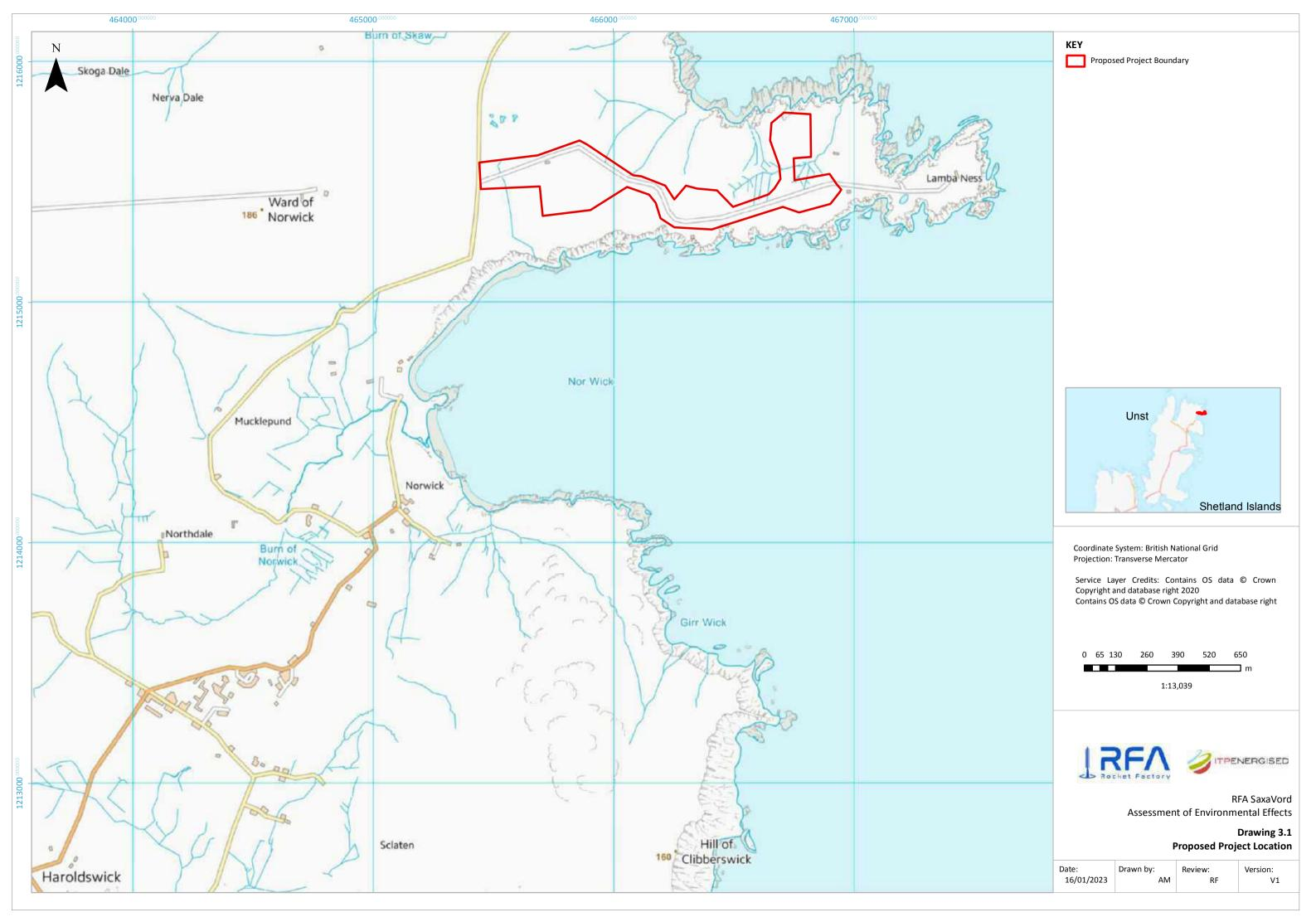


Date: 20/09/2023	Drawn by: AN	Checked by:	IW	Version: Draft/V1	



# Chapter 3 Drawing 3.1 Proposed Project Location

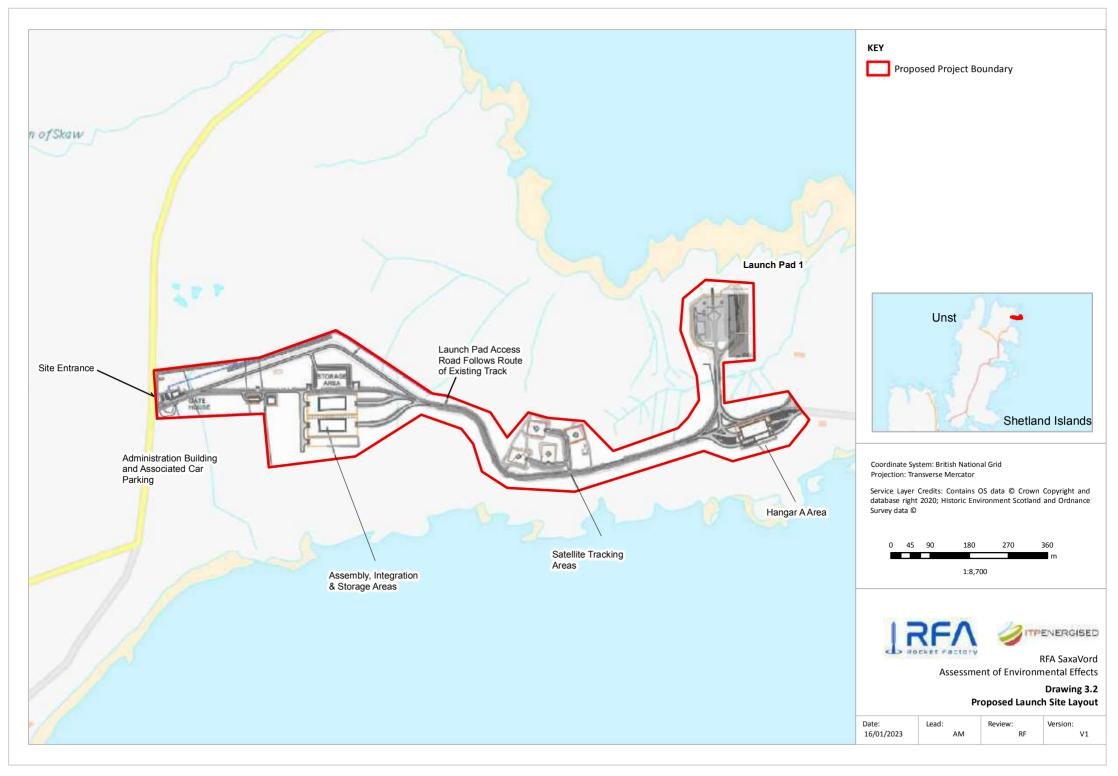






# Chapter 3 Drawing 3.2 Proposed Launch Site Layout

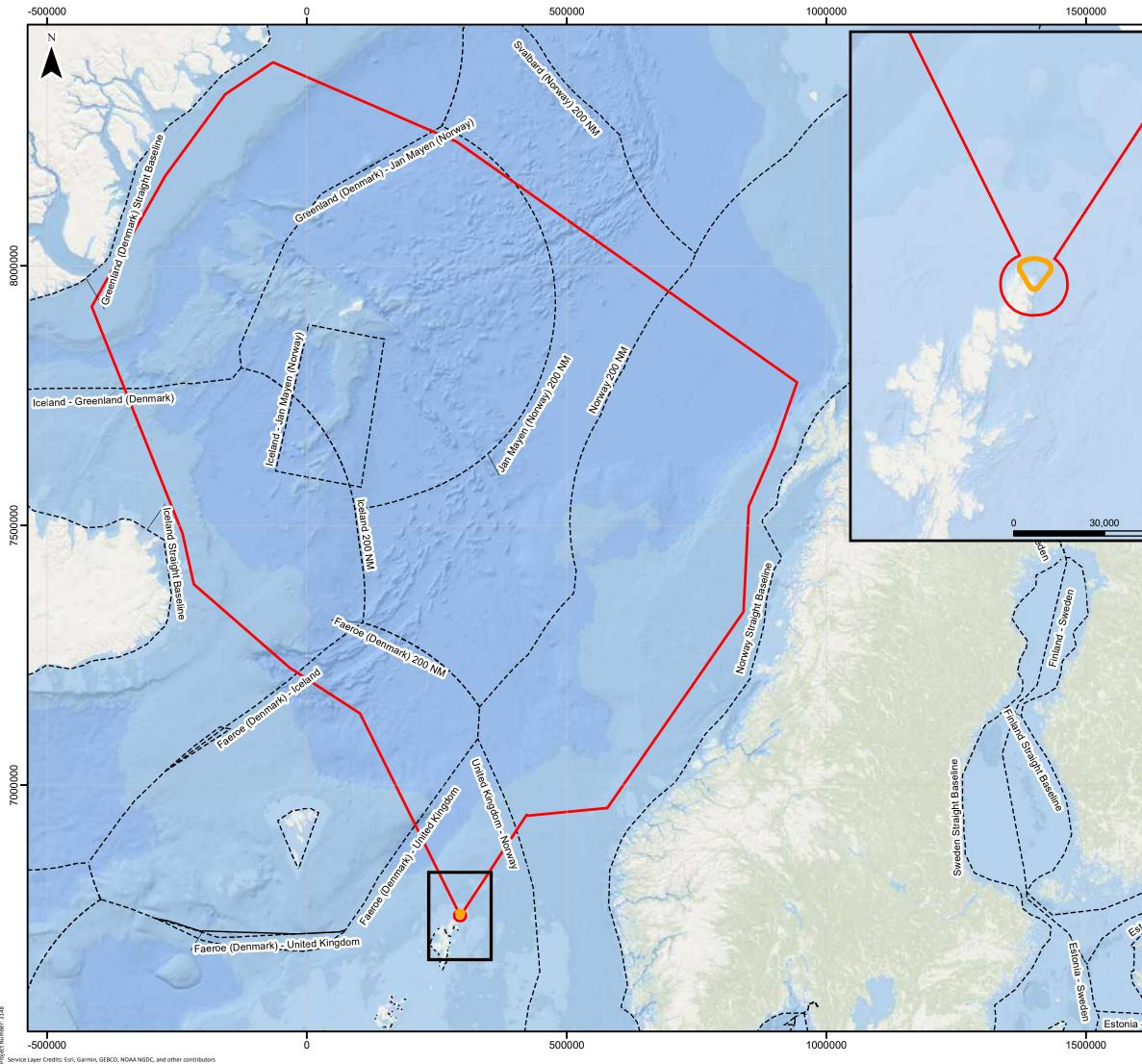






Chapter 3 Drawing 3.3 North Atlantic Environmental Zone of Influence



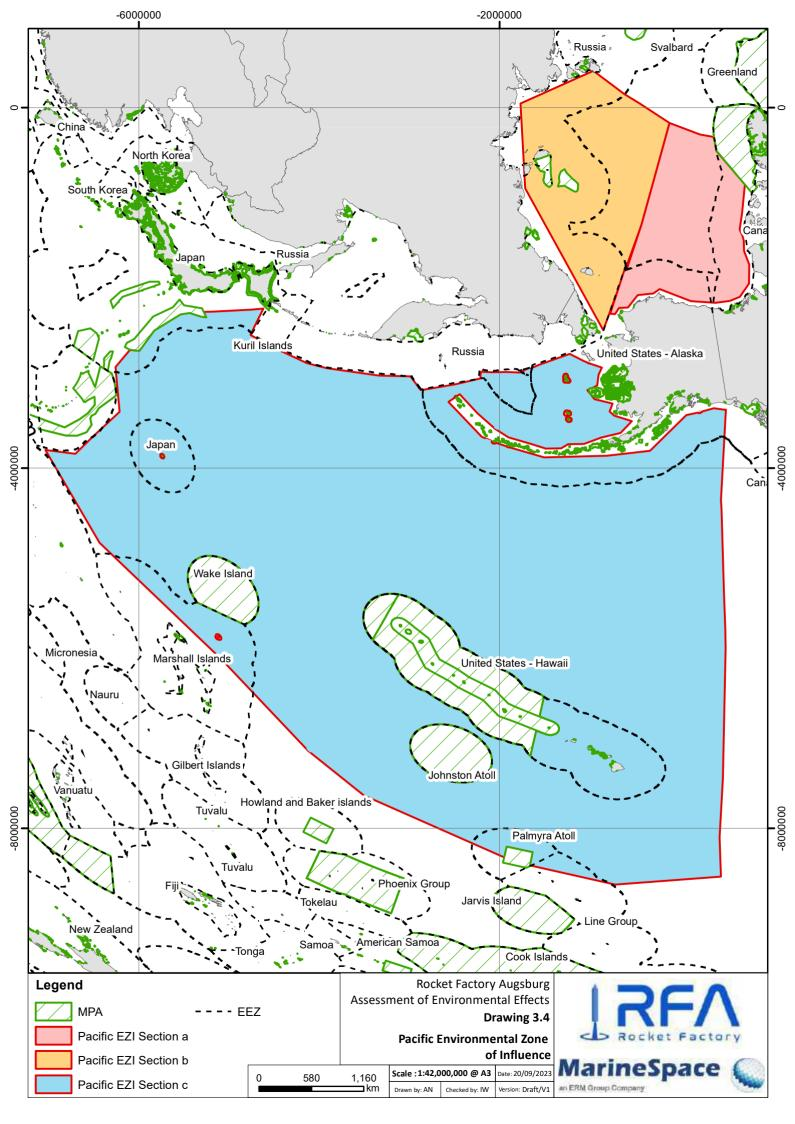


	Legen	d				
	Launch Exclusion Zone					
	North Atlantic Environmental Zone					
100		Influence				
	EE	EZ bound	laries	S		
100						
100						
700						
100 C						
60,000						
m						
A Contraction of the second						
A MARINE						
and the second						
122						
A. C.						
1 the second						
	0	17(	0,000		340,	000
C.		170	,000			m
ar al al	Scale 1:7,000,000 @ A3					
1		- 0				
111-		-/\	Ma	arineS	pa	ce 🔾
Finland	D Rocket	Factory				
ona Finland				cket Facto		
1. S. 4	As	ssessmen	t of I	Environm	enta	l Effects
- 1.					Drav	wing 3.3
1		Nort	h At	lantic Env		
Latvia	Date: 19/09/2023	Drawn by: AN		Zone		sion: Draft/V1
	L					



# Chapter 3 Drawing 3.4 Pacific Environmental Zone of Influence

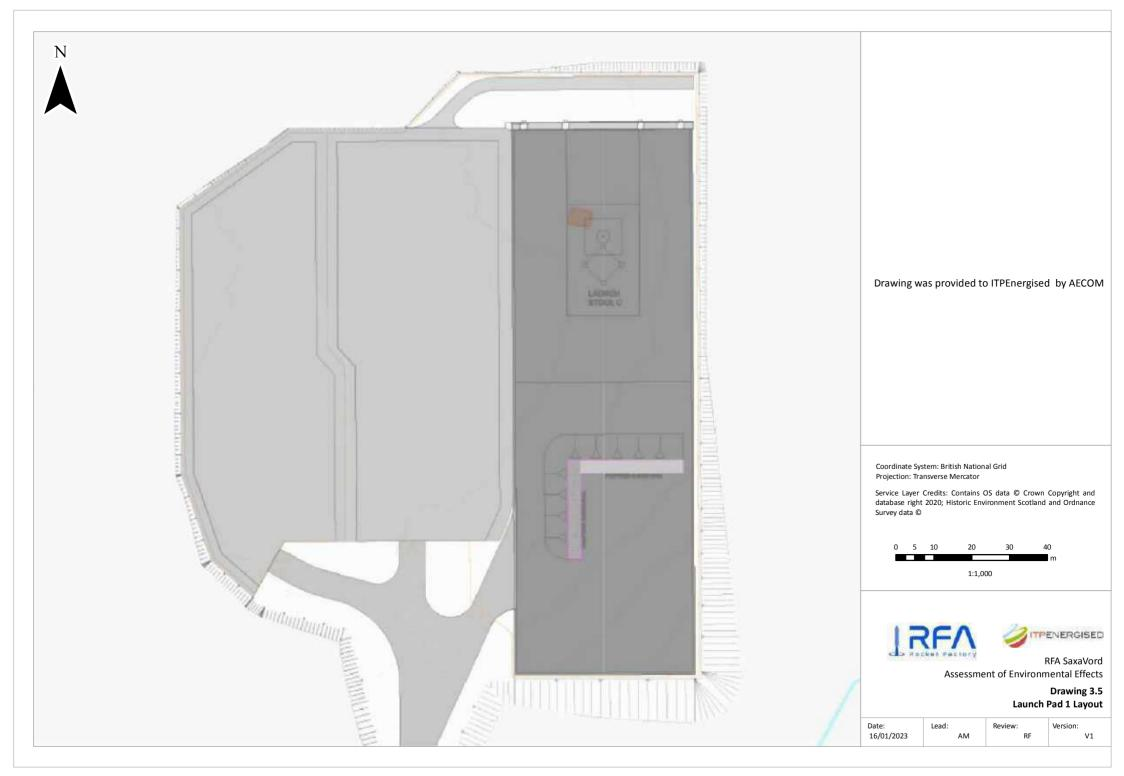






# Chapter 3 Drawing 3.5 Launch Pad 1 Layout







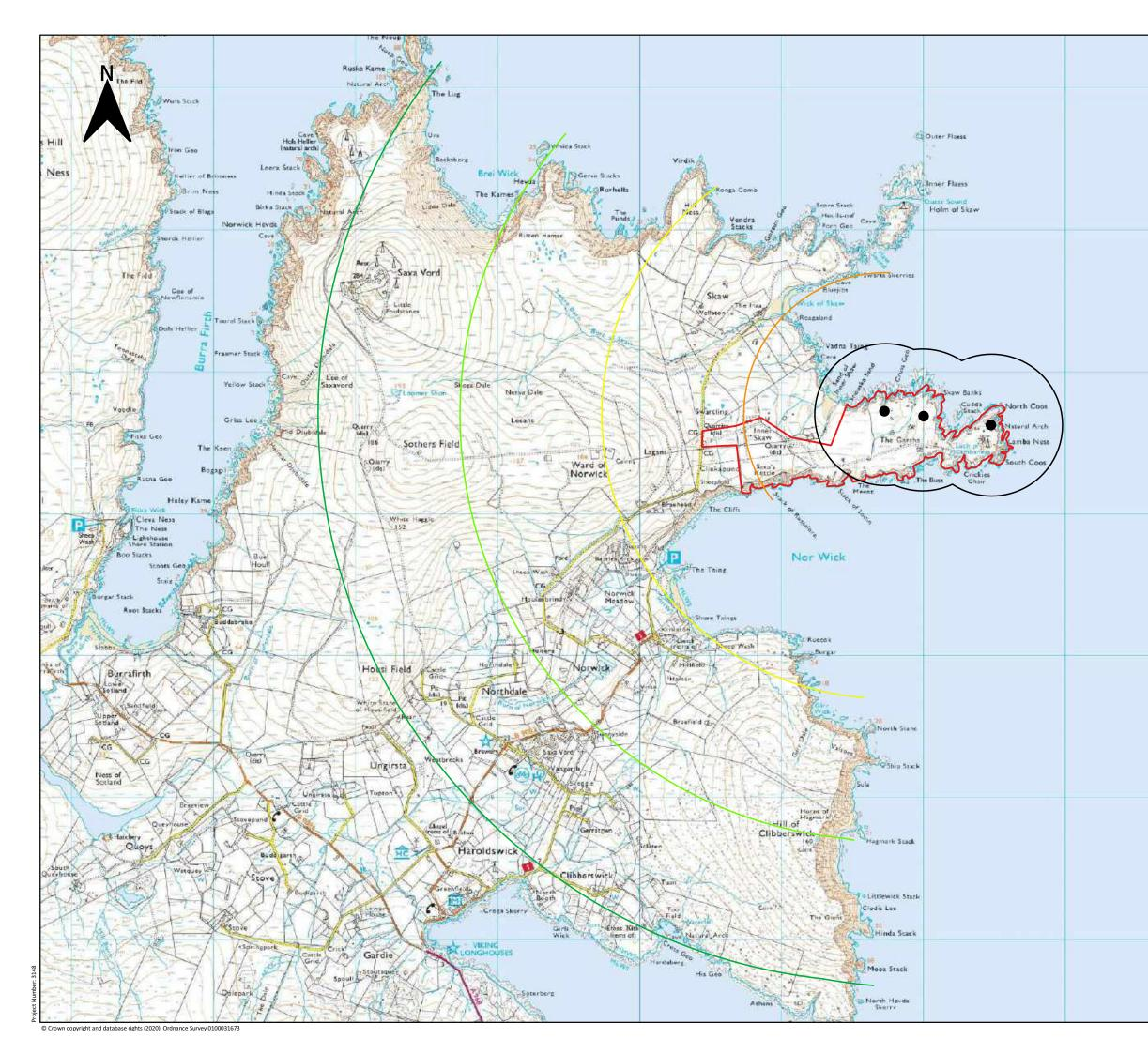
Chapter 4 -





#### Chapter 5 SaxaVord Spaceport Drawing 5.1 Breeding Birds Study Area



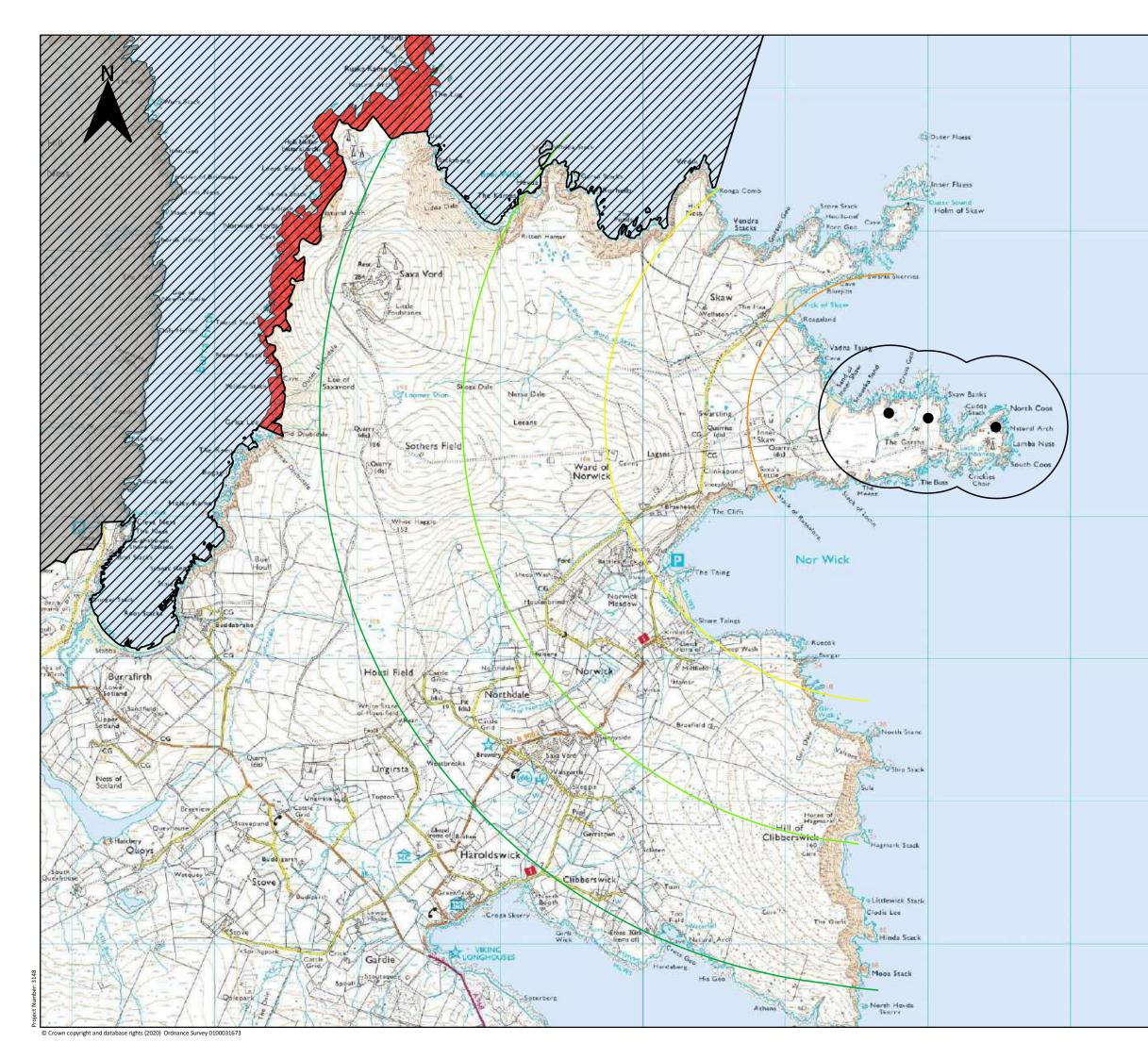







#### Chapter 5 SaxaVord Spaceport Drawing 5.2 Designated Sites



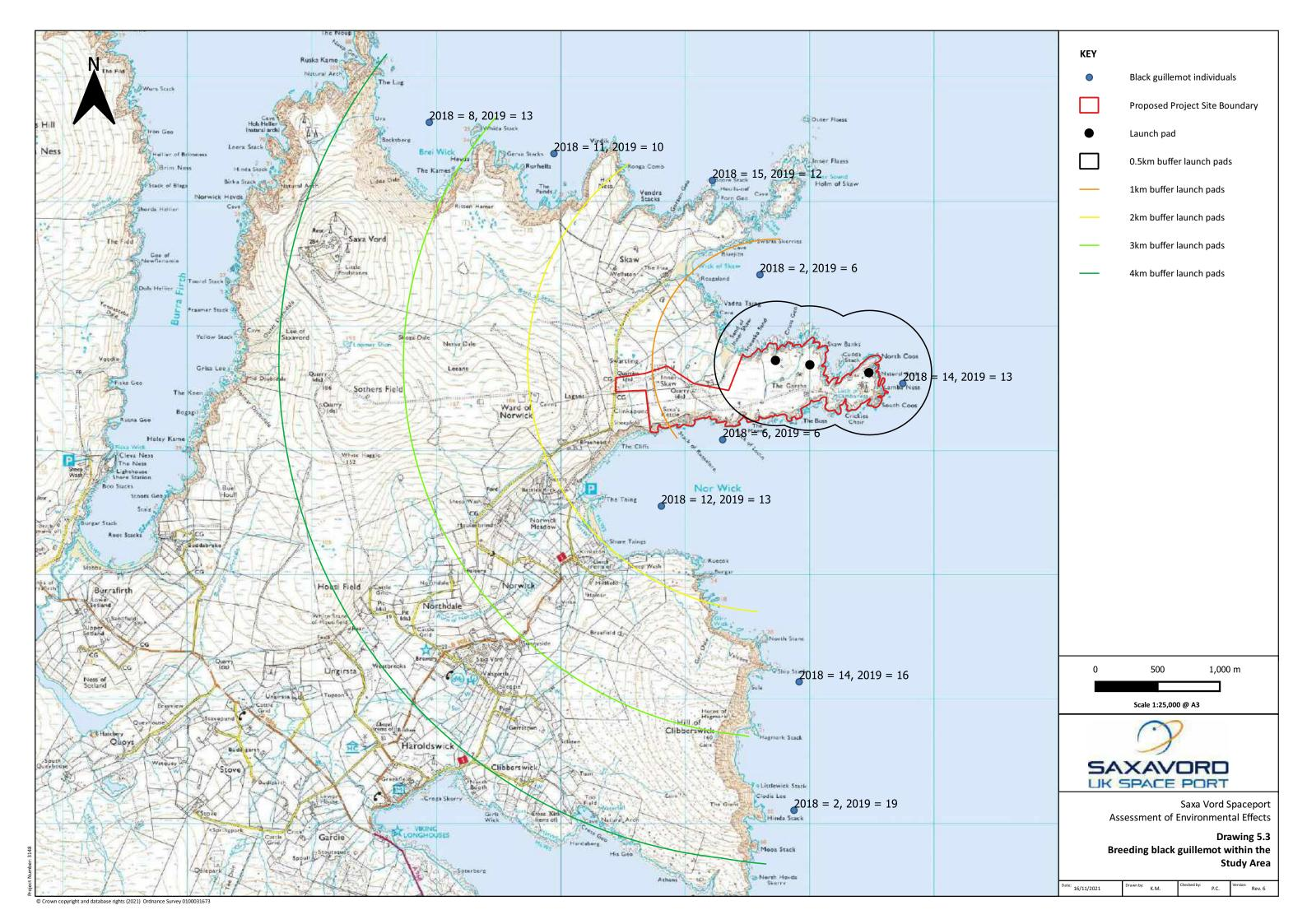






Chapter 5 SaxaVord Spaceport Drawing 5.3 Breeding Black Guillemot within EZI

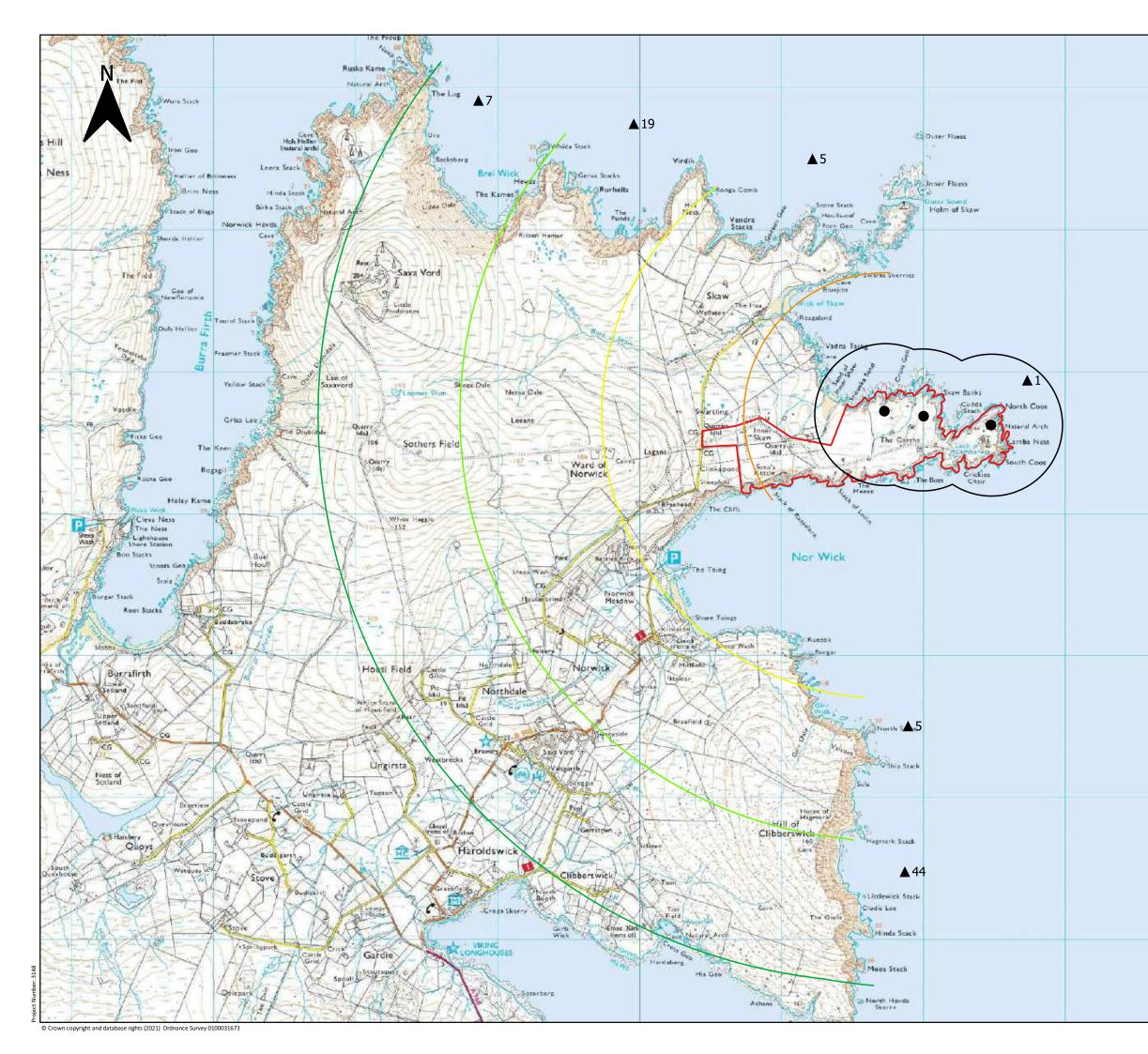






#### Chapter 5 SaxaVord Spaceport Drawing 5.4 Breeding Shag within EZI



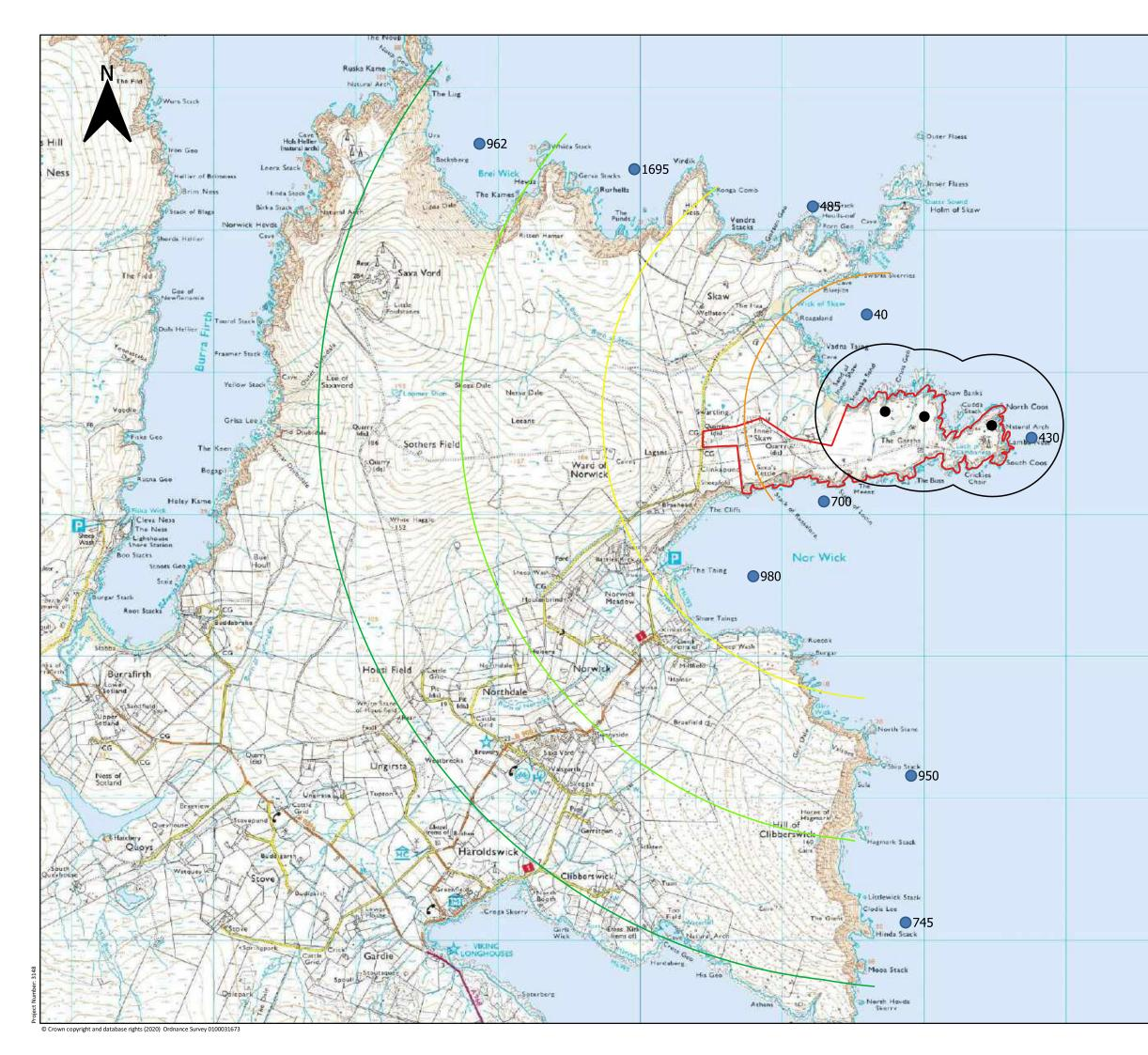







#### Chapter 5 SaxaVord Spaceport Drawing 5.5 Breeding Fulmar within EZI



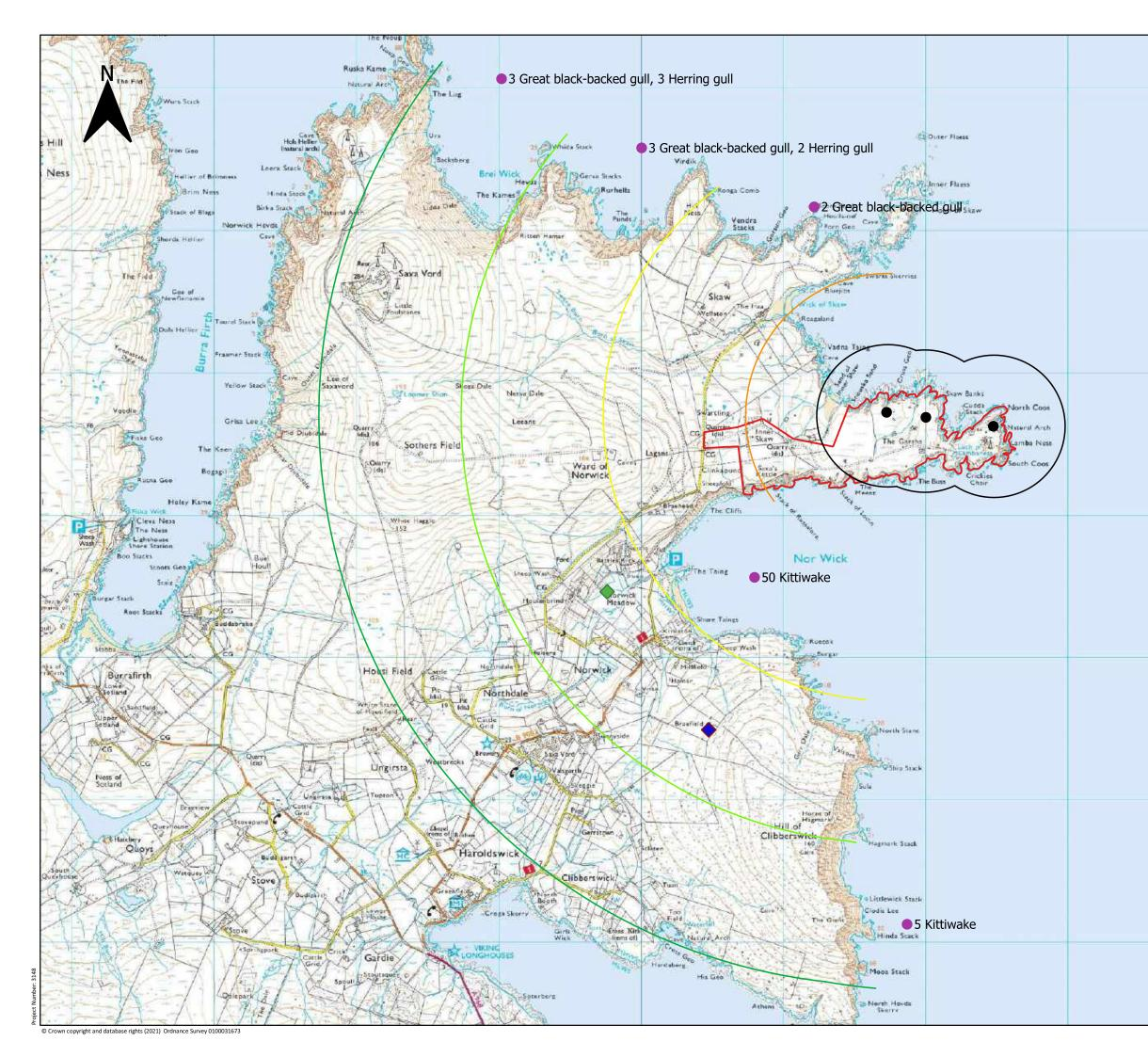


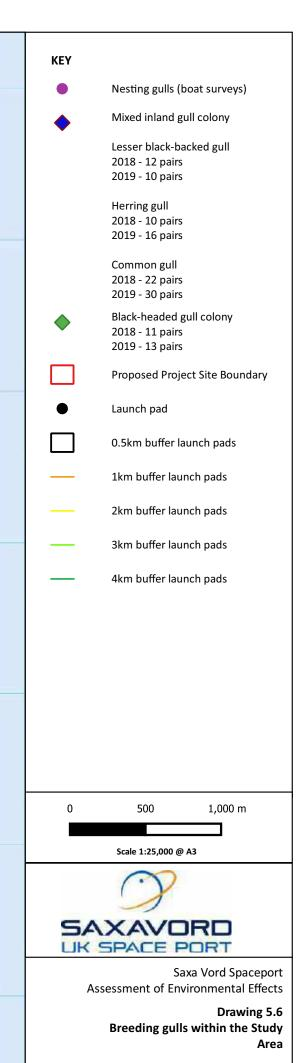




#### Chapter 5 SaxaVord Spaceport Drawing 5.6 Breeding Gulls within EZI





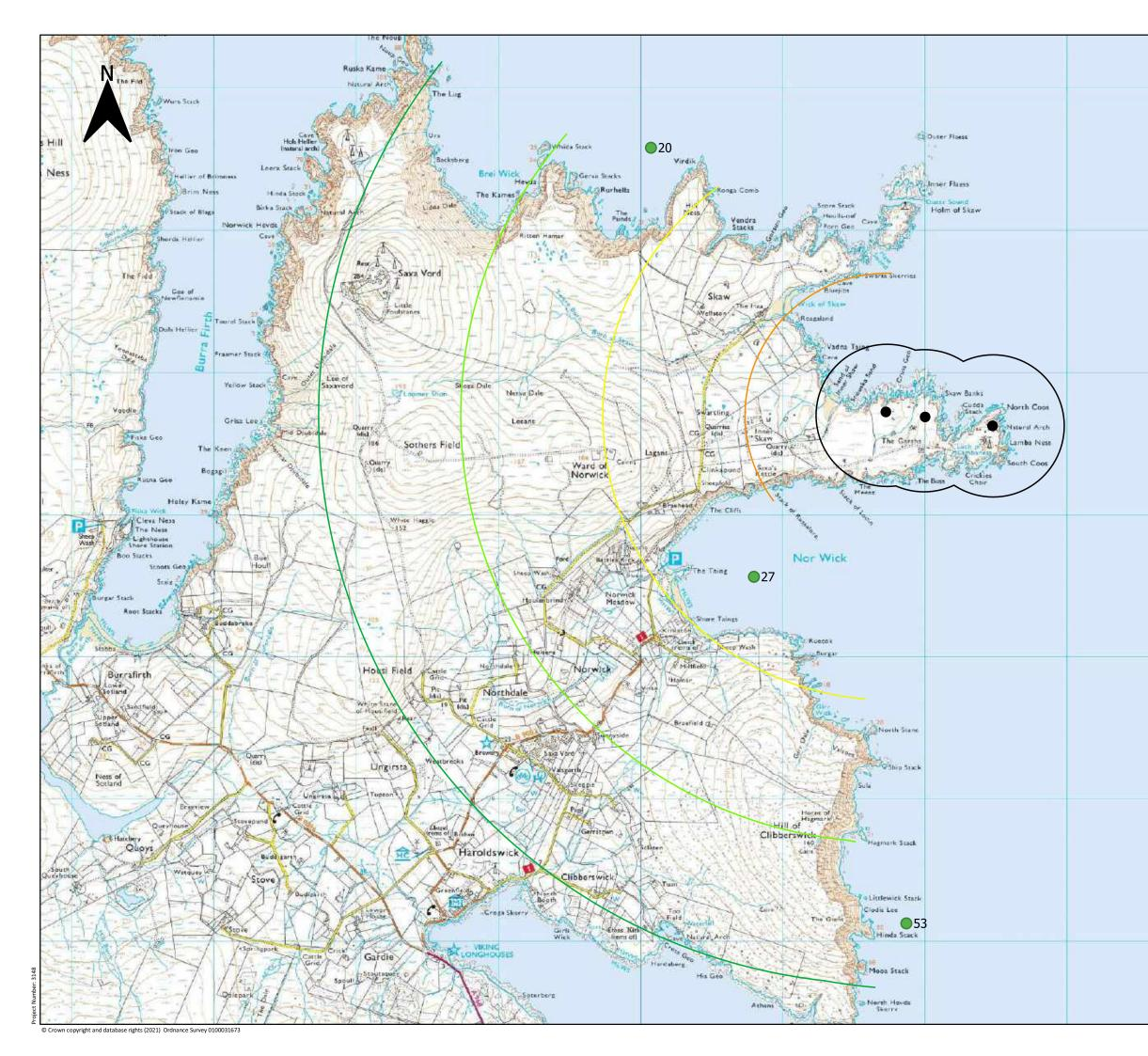


<sup>e:</sup> 16/11/2021	Drawn by: K.M.	Checked by: P.C.	Version: Rev. 6



#### Chapter 5 SaxaVord Spaceport Drawing 5.7 Breeding Common Guillemot within EZI



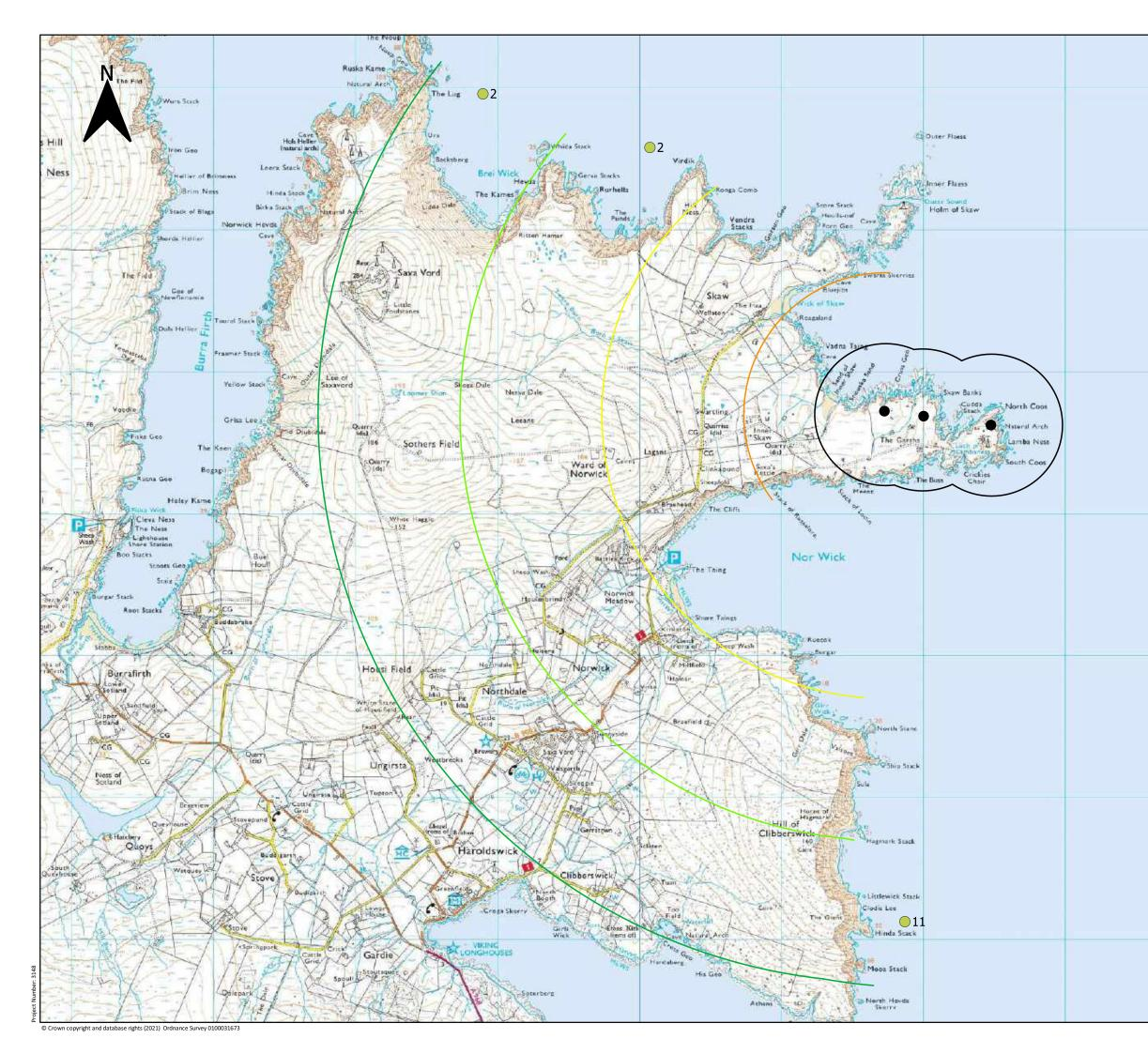






#### Chapter 5 SaxaVord Spaceport Drawing 5.8 Breeding Razorbill within EZI



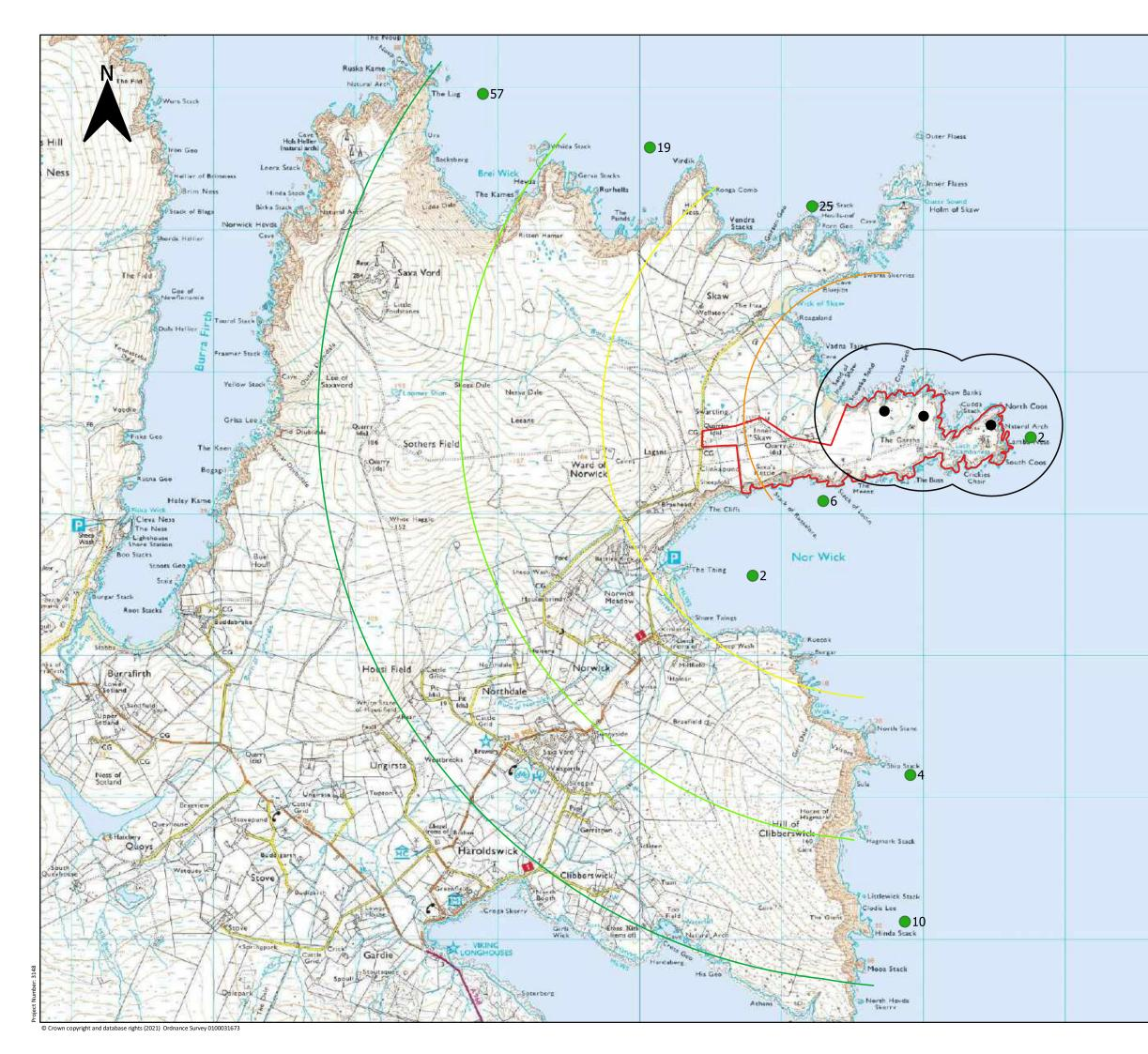






#### Chapter 5 SaxaVord Spaceport Drawing 5.9 Breeding Puffins within EZI



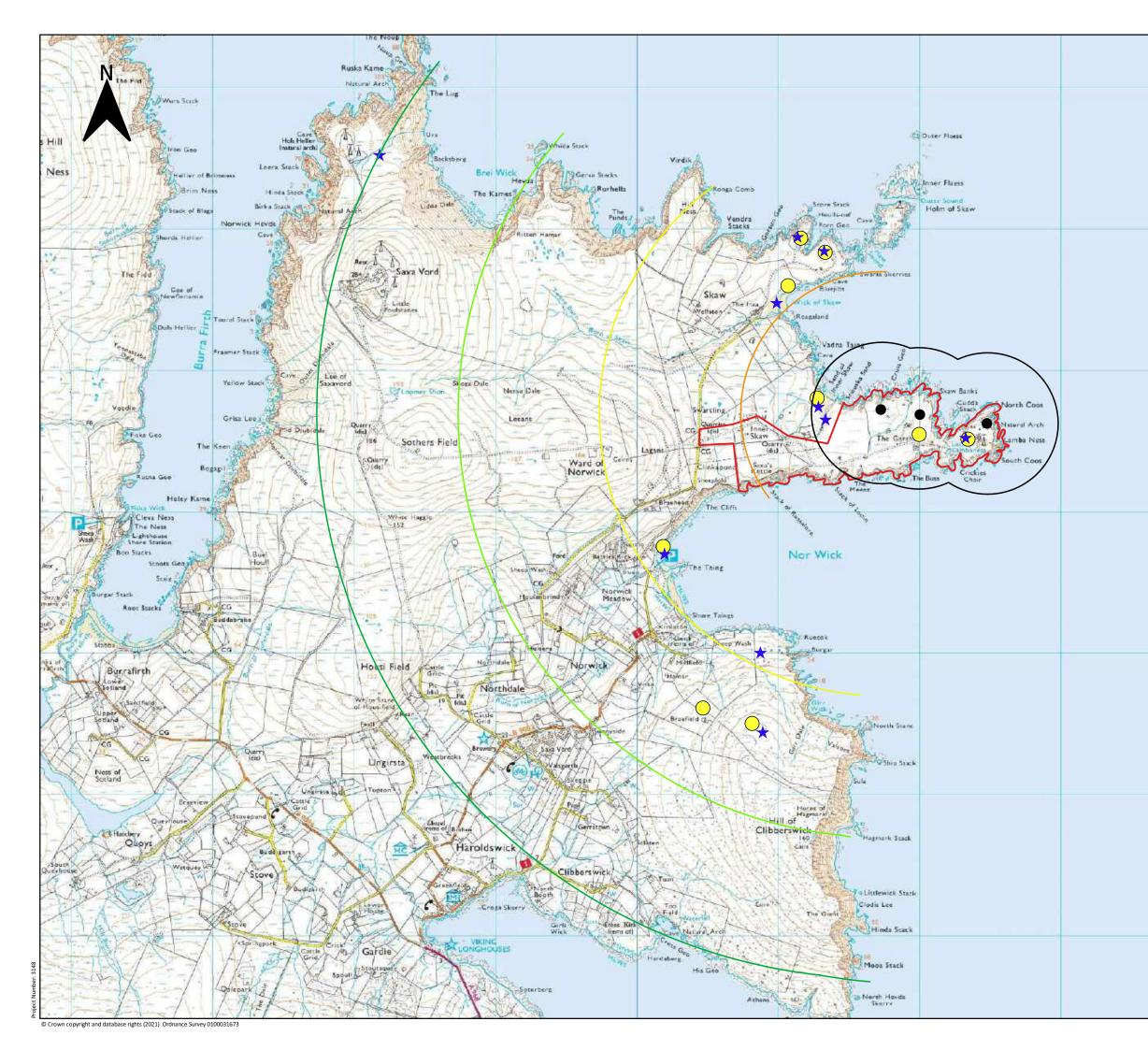






Chapter 5 SaxaVord Spaceport Drawing 5.10 Breeding Ringed Plover within EZI





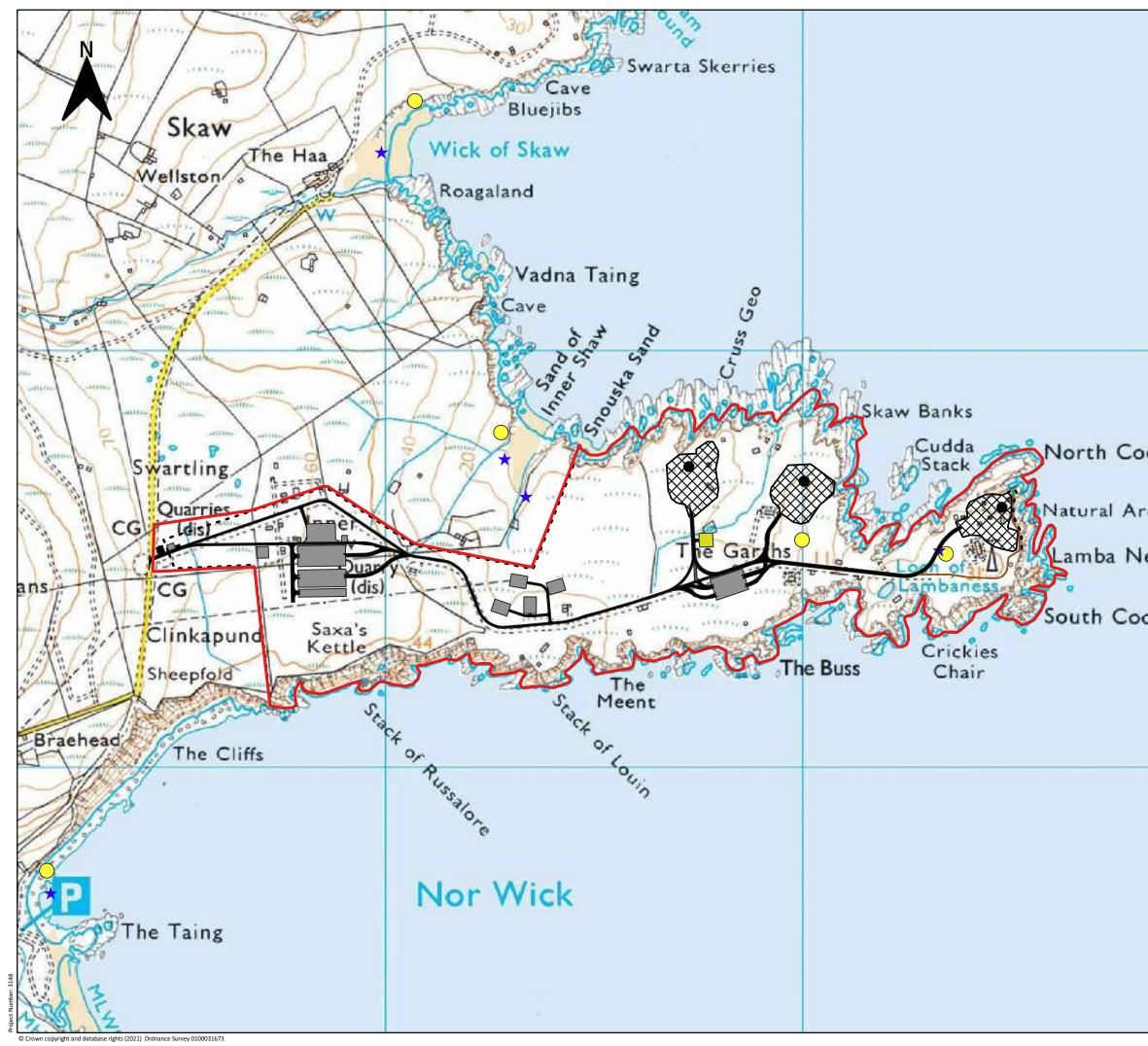


КЕҮ					
Ringed plover territory centre					
$\bigcirc$	2018				
*	2019				
	Proposed Pr	roject Site Bo	oundary		
•	Launch pad				
	0.5km buffe	er launch pad	s		
	1km buffer	launch pads			
	2km buffer	launch pads			
	3km buffer	launch pads			
	4km buffer	launch pads			
	F00	1.00			
0	500	1,000	וח כ		
	Scale 1:25,00	0 @ A3			
$\sim$					
SAXAVORD					
UK SPACE PORT					
Saxa Vord Spaceport Assessment of Environmental Effects					
Drawing 5.10 Breeding ringed plover within the					
			tudy Area		
Date: 16/11/2021	Drawn by: K.M.	Checked by: P.C.	Version: Rev. 6		



Chapter 5 SaxaVord Spaceport Drawing 5.11 Breeding Ringed Plover within the Proposed Project Boundary



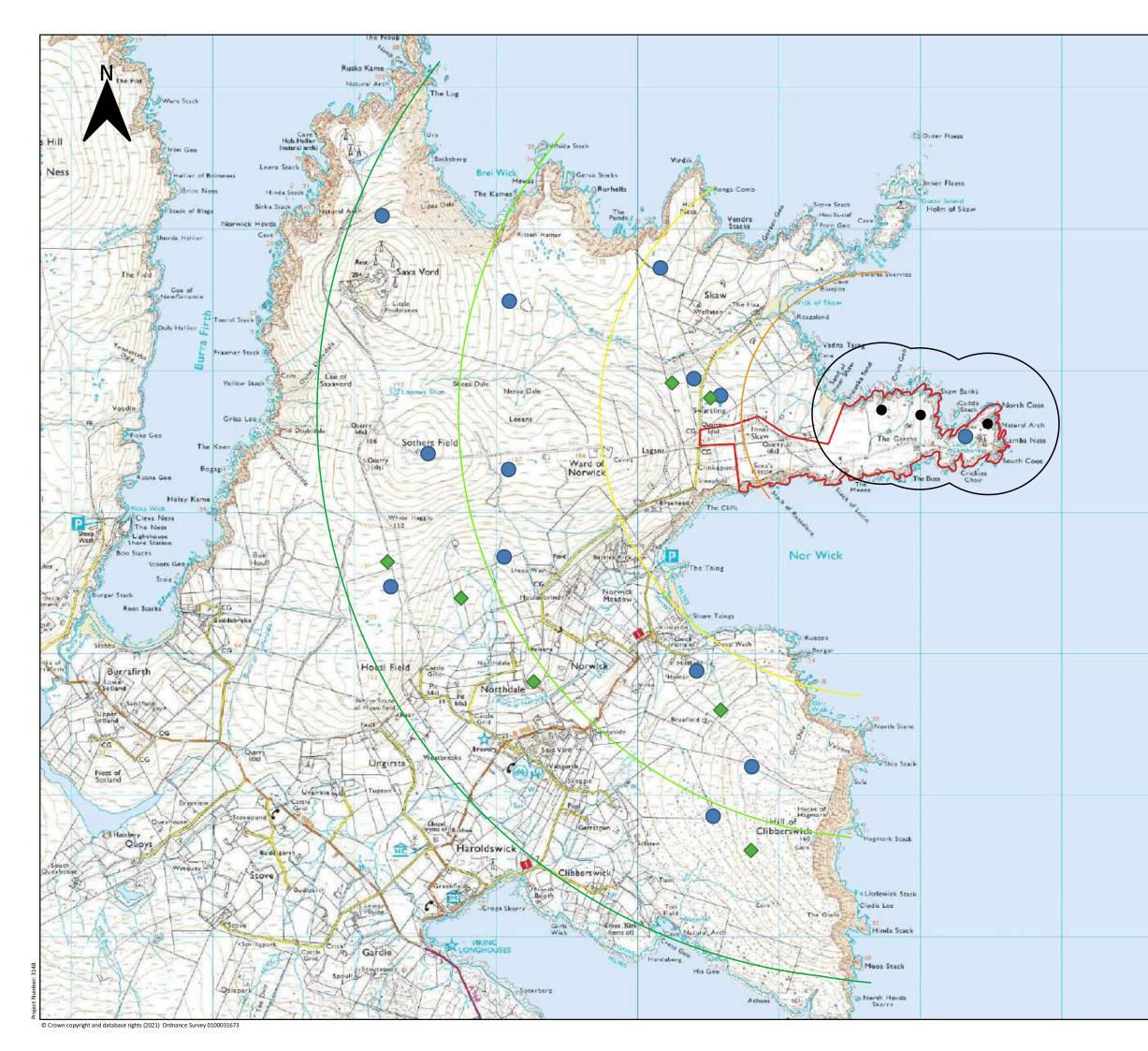


	КЕҮ			
	Ringed plover territory centre			
	0	2018		
	*	2019		
	Spacep	ort design layout		
		Infrastructure/bu	ilding	
		Fenced launch pa	id area	
		Road		
		Construction com	npound	
		Temporary constr	ruction compound	
		Track to wildlife h	ide	
		Wildlife hide		
	•	Launch pad		
os	•••	Fence		
03		Proposed Project	Site Boundary	
ch				
ess				
os				
	0	200	400 m	
		200		
		Scale 1:15,000 @ A3		
		$\bigcirc$		
	4	Saxa Assessment of Enviro	Vord Spaceport onmental Effects	
		Breeding ringed pl Proposed Pi	Drawing 5.11 lover within the roject Boundary	
	Date: 16/11/2021	Drawn by: K.M. Checked by	P.C. Version: Rev. 6	



Chapter 5 SaxaVord Spaceport Drawing 5.12 Breeding Golden Plover within EZI





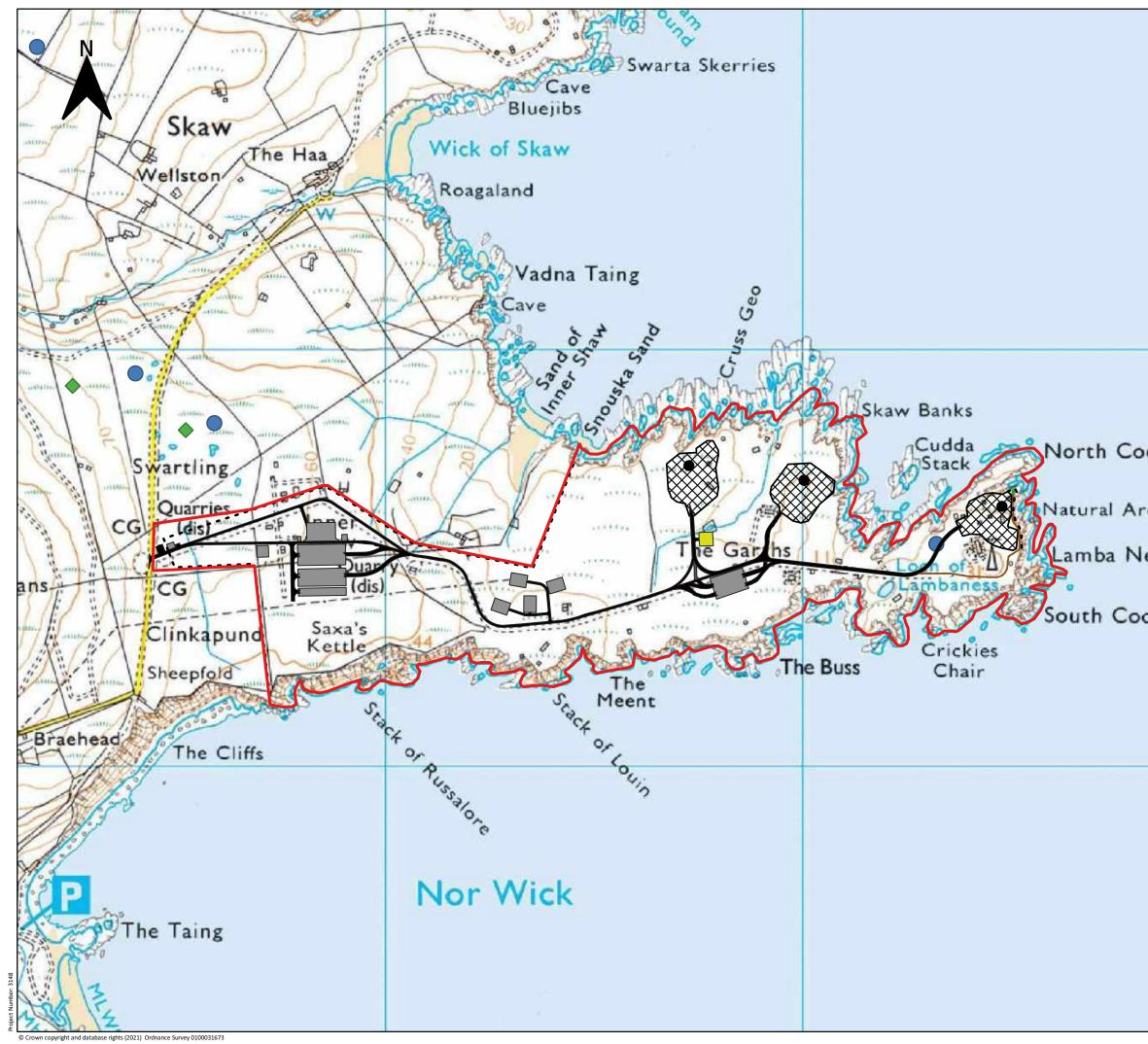


Golden plover territory centre				
Golden pl		y centre		
	2018			
	2019			
	Proposed Pr	roject Site Bo	undary	
•	Launch pad			
	0.5km buffe	r launch pade	5	
	1km buffer	launch pads		
	2km buffer	launch pads		
	3km buffer	launch pads		
	4km buffer	aunch pads		
0	500	1,000	) m	
	Scale 1:25,00	0 @ A3		
		)		
	3			
and the second second	SPACE	PORT		
		Saxa Vord S		
Asse	essment of E		al Effectst wing 5.12	
Ві	reeding gold	en plover w		
Date: 16/11/2021	Drawn by: K.M.	Checked by: P.C.	Version: Rev. 6	



Chapter 5 SaxaVord Spaceport Drawing 5.13 Breeding Golden Plover within Proposed Project Boundary



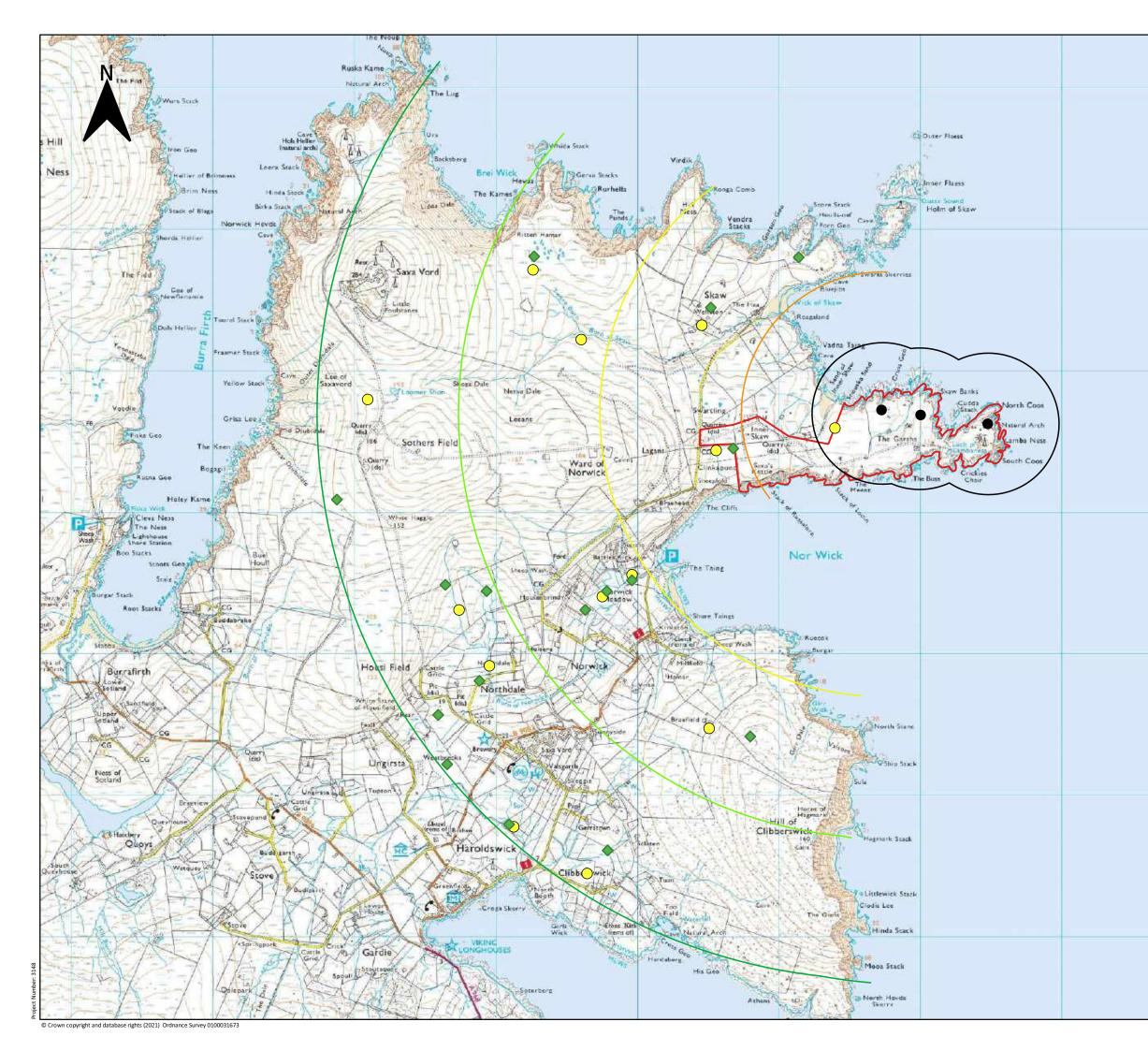


	КЕҮ		
	Golden	plover territory cer	ntre
	•	2018	
		2019	
	Spacepo	ort design layout	
		Infrastructure/bu	uilding
		Fenced launch p	ad area
		Road	
		Construction cor	npound
		Temporary const	ruction compound
		Track to wildlife I	nide
		Wildlife hide	
	•	Launch pad	
os		Fence	
.03		Proposed Project	t Site Boundary
ch			
ess			
os			
	0	200	400 m
		Scale 1:15,000 @ A	3
		3	
	SAXAVORD		
	Saxa Vord Spaceport		
	Assessment of Environmental Effects Drawing 5.13		
	Breeding golden plover within the Proposed Project Boundary		
	Date: 16/11/2021	Drawn by: K.M.	
	10/11/2021	N.WL	nev. u



## Chapter 5 SaxaVord Spaceport Drawing 5.14 Breeding Curlew within EZI





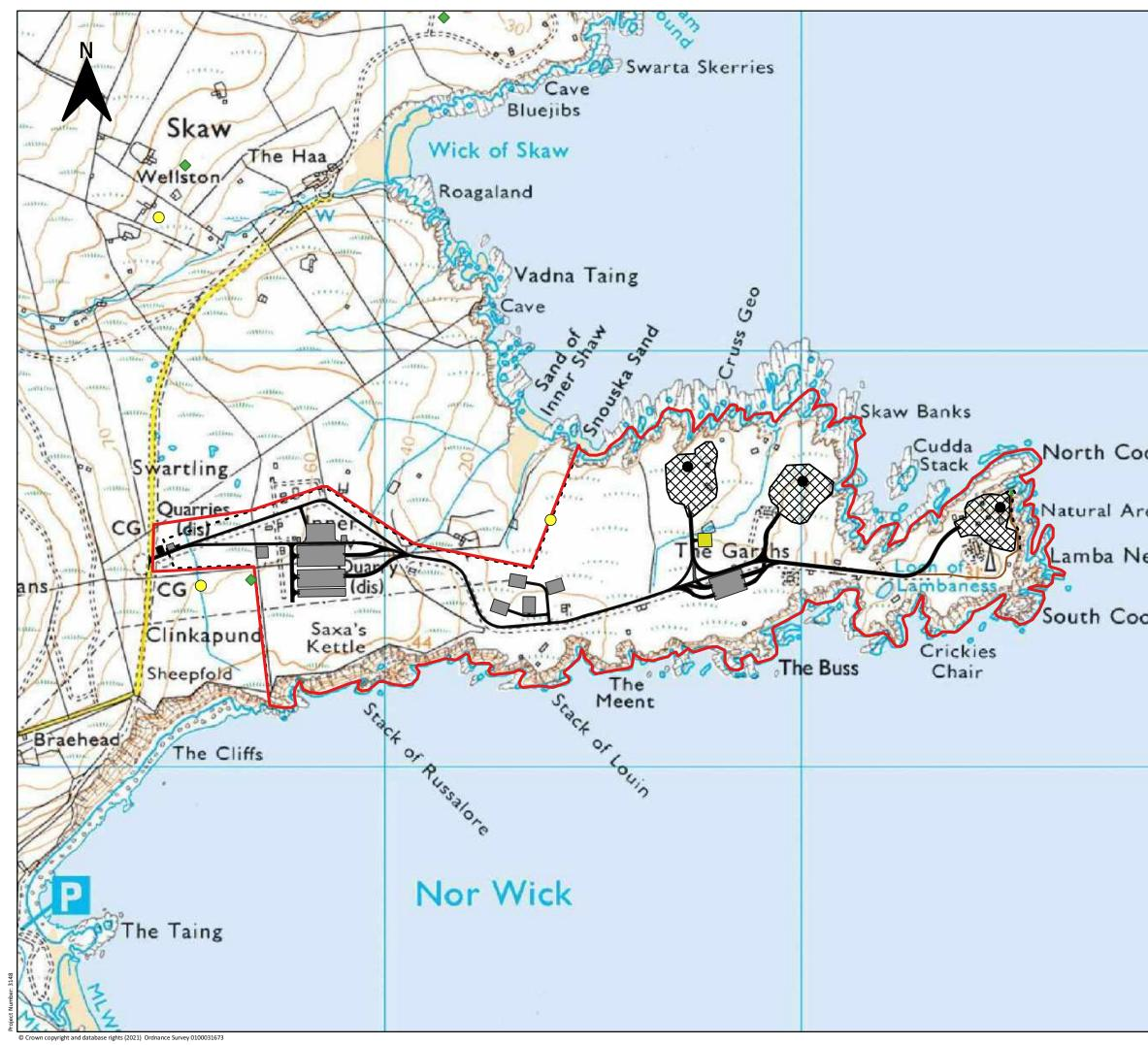


Curlew te	rritory centre	2	
<u> </u>	2019		
•	2018		
	Proposed Pr	oject Site Bo	undary
•	Launch pad		
	0.5km buffe	r launch pad	s
	1km buffer l	aunch pads	
	2km buffer l	aunch pads	
	3km buffer l	aunch pads	
 	4km buffer l	aunch pads	
0	500	1,000	) m
	Scale 1:25,000	) @ A3	
	0	>	
54	XAV	nen	
	SPACE	PORT	
Ass	sessment of I	Saxa Vord S Environment	
-	Prooding and		wing 5.14
	Breeding curl	ew within t	Area
Date: 16/11/2021	Drawn by: K. M.	Checked by: P.C.	Version: Rev. 6



## Chapter 5 SaxaVord Spaceport Drawing 5.15 Breeding Curlew within Proposed Project Boundary



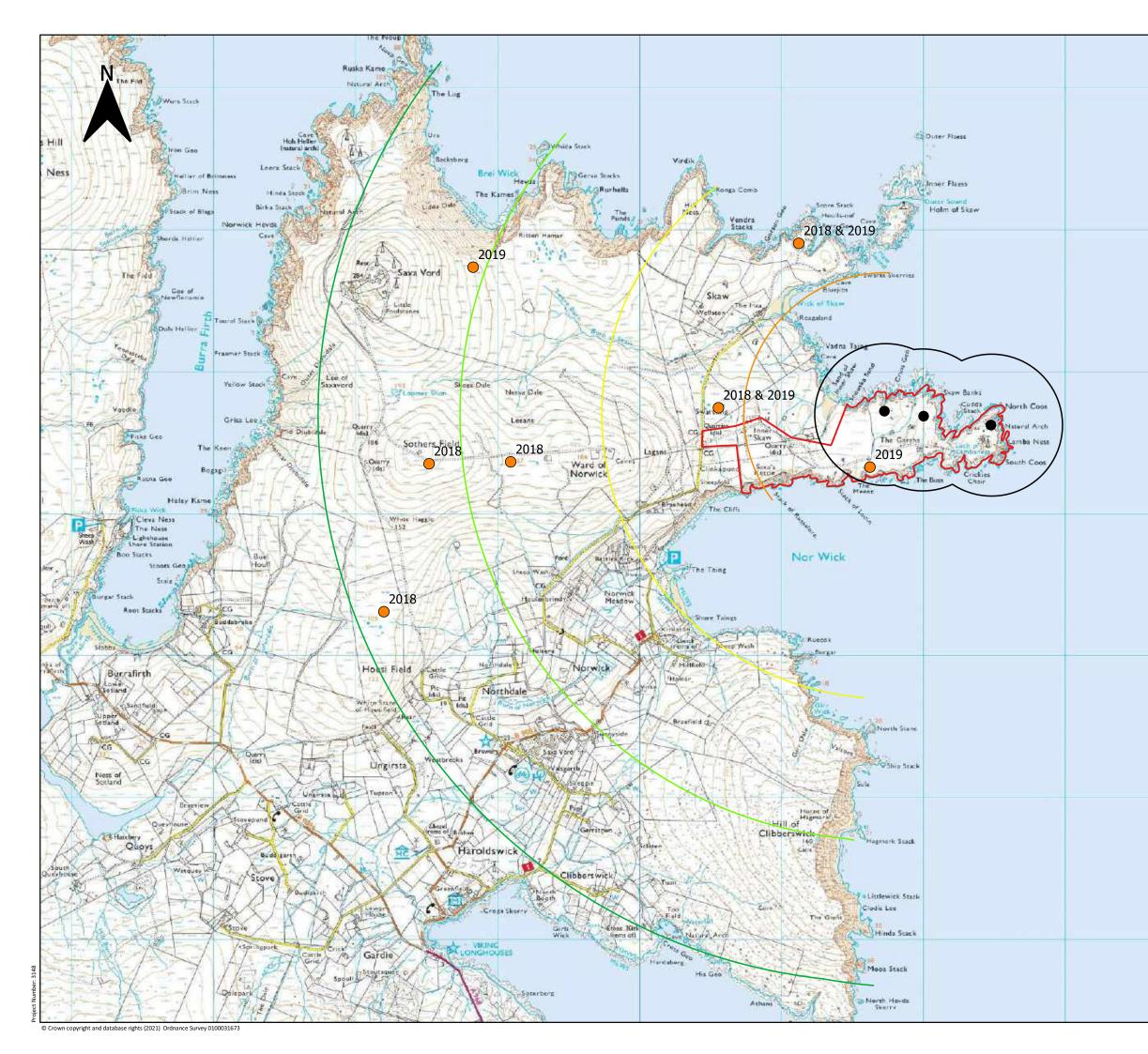


	КЕҮ		
	Curlew	territory centre	
	<b>O</b>	2019	
	•	2018	
	Spacepo	ort design layout	
1		Infrastructure/b	uilding
		Fenced launch p	ad area
		Road	
		Construction cor	npound
		Temporary const	ruction compound
		Track to wildlife	hide
		Wildlife hide	
	•	Launch pad	
os		Fence	
03		Proposed Projec	t Site Boundary
ch			
ess			
os			
	0	200	400 m
		200	
		Scale 1:15,000 @ A	3
		$\bigcirc$	
	SAXAVORD		
	А	Sax ssessment of Envir	a Vord Spaceport ronmental Effects
			Drawing 5.15 urlew within the roject Boundary
	Date: 16/11/2021	Drawn by: K.M.	by: P.C. Version: Rev. 6



## Chapter 5 SaxaVord Spaceport Drawing 5.16 Breeding Dunlin within EZI



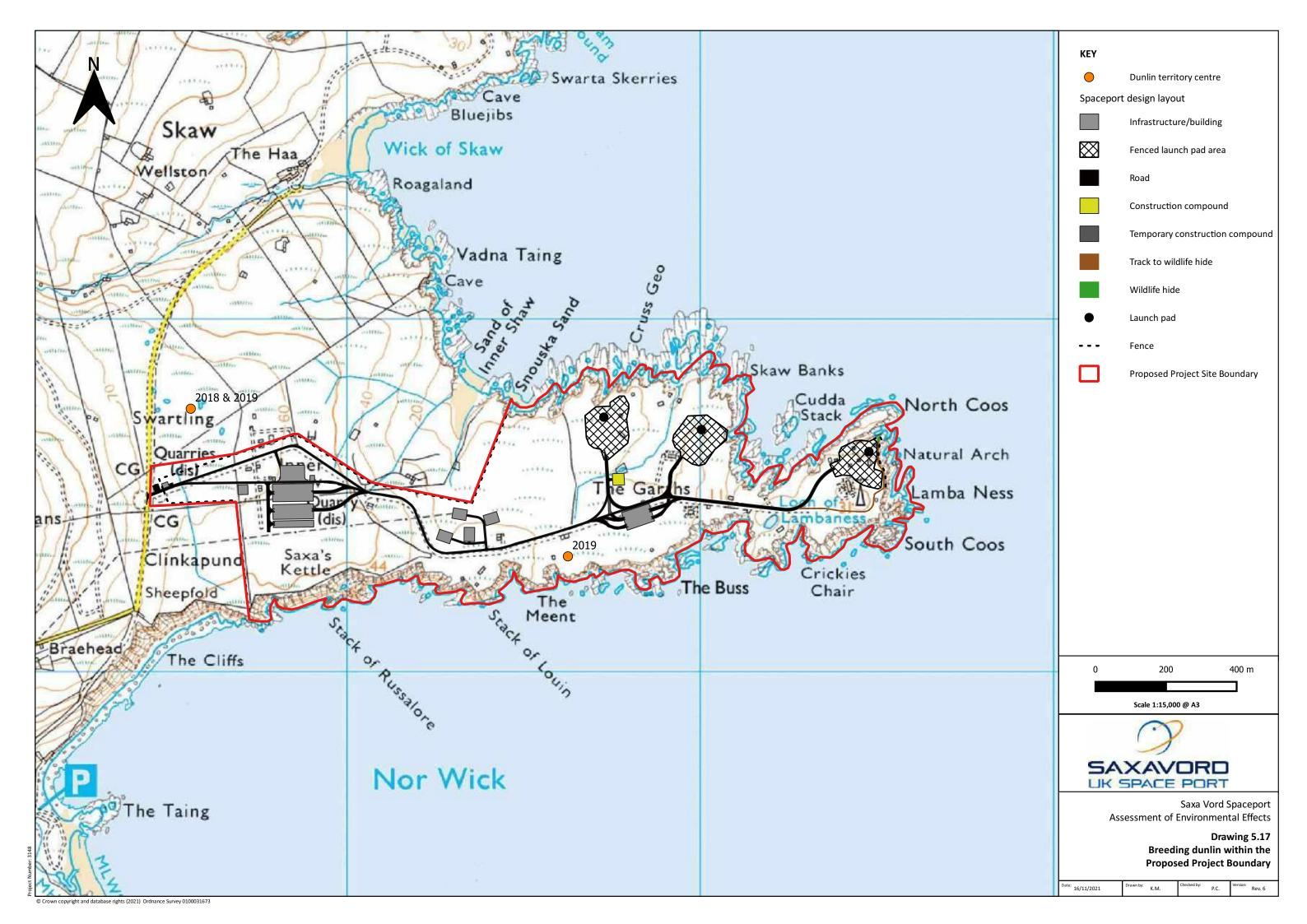






## Chapter 5 SaxaVord Spaceport Drawing 5.17 Breeding Dunlin within Proposed Project Boundary

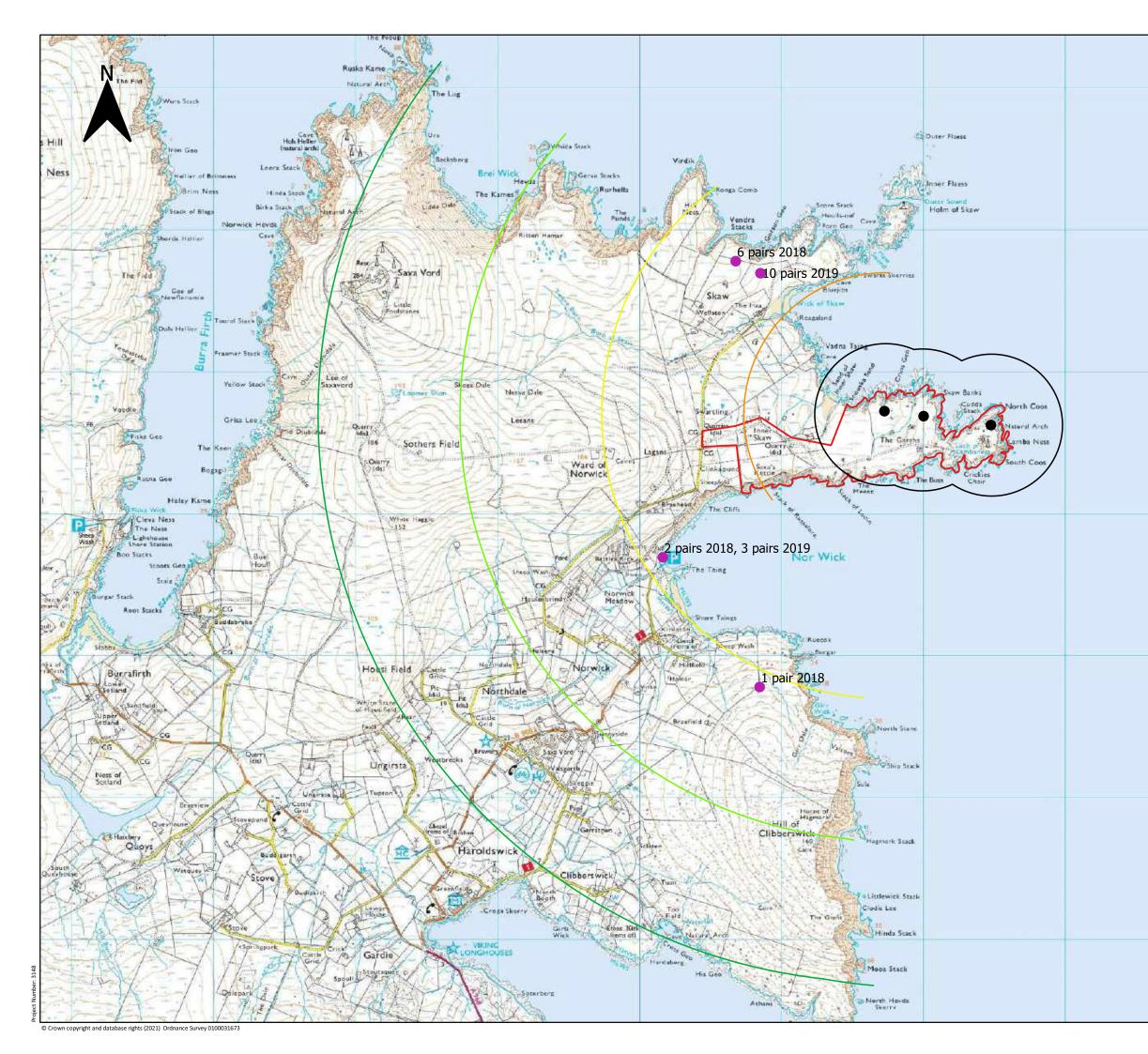






# Chapter 5 SaxaVord Spaceport Drawing 5.18 Breeding Arctic Tern within EZI



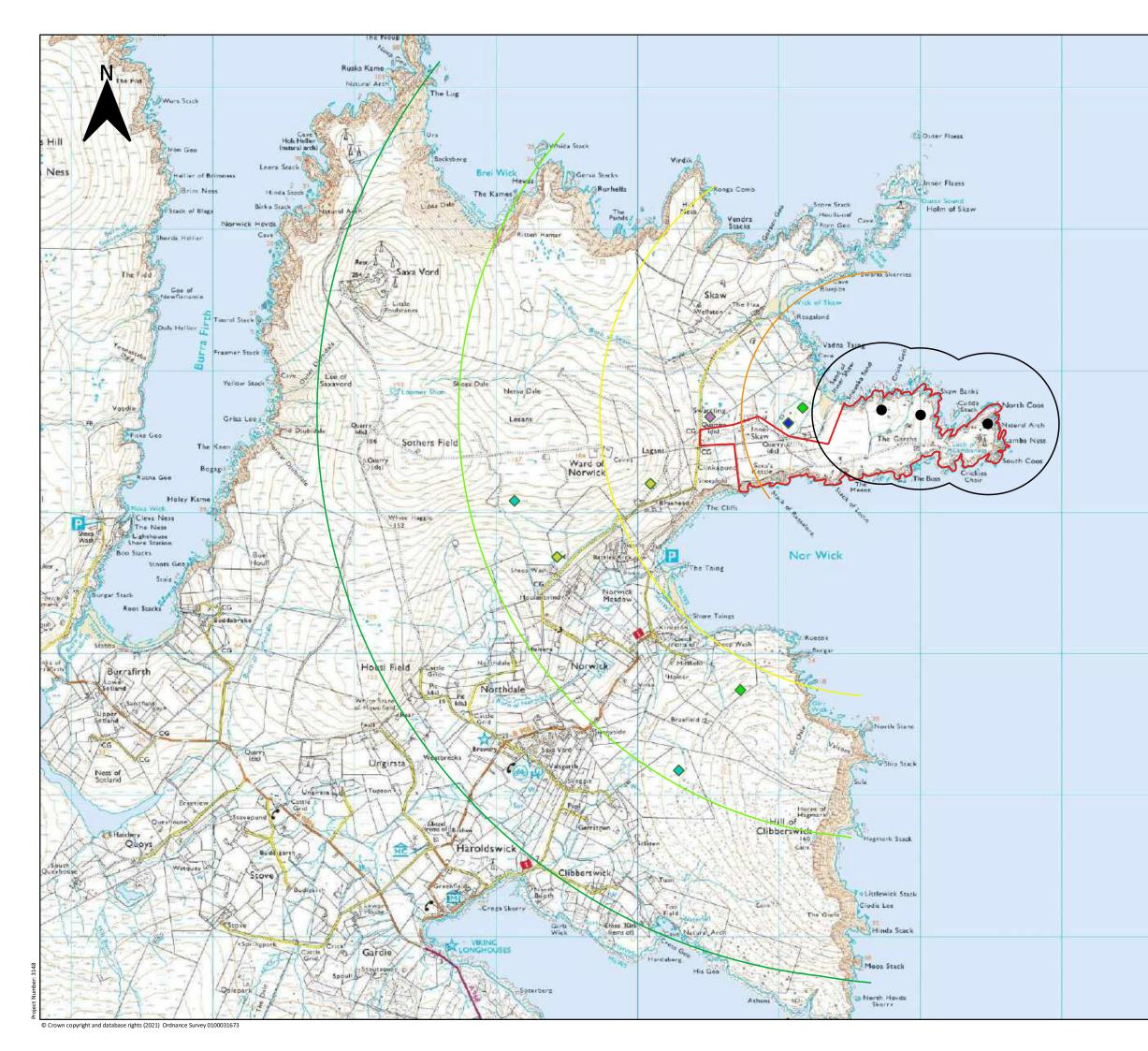






Chapter 5 SaxaVord Spaceport Drawing 5.19 Breeding Arctic Skua within EZI





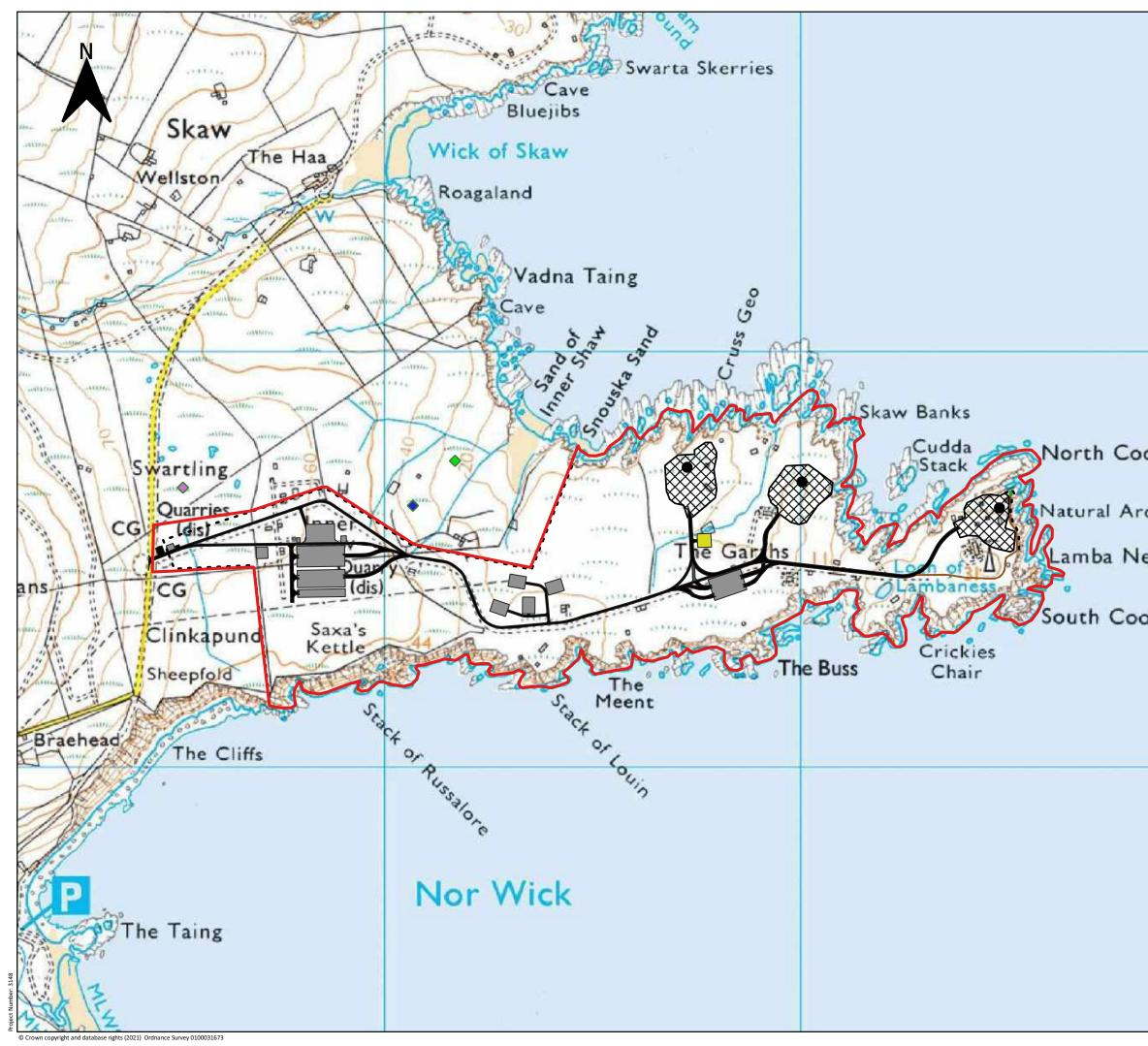
#### KEY

Arctic skua territory centre				
<b>♦</b>	1 pair 2018	and 19 2 pair	2020	
<b>♦</b>	2018			
<ul><li>♦</li></ul>	2018 & 201	9		
<b></b>	2019			
٠	2020			
	Proposed P	roject Site Bo	undary	
•	Launch pad			
	0.5km buffe	er launch pade	5	
	1km buffer	launch pads		
	2km buffer	launch pads		
	3km buffer	launch pads		
	4km buffer	launch pads		
0	500	1,000	m	
	Scale 1:25,00	0 @ A3		
$\sim$				
SAXAVORD				
UK SPACE PORT				
Saxa Vord Spaceport Assessment of Environmental Effects				
Drawing 5.19 Breeding arctic skua within the				
			udy Area	
Date: 16/11/2021	Drawn by: K.M.	Checked by: P.C.	Version: Rev. 6	



Chapter 5 SaxaVord Spaceport Drawing 5.20 Breeding Arctic Skua within Proposed Project Boundary



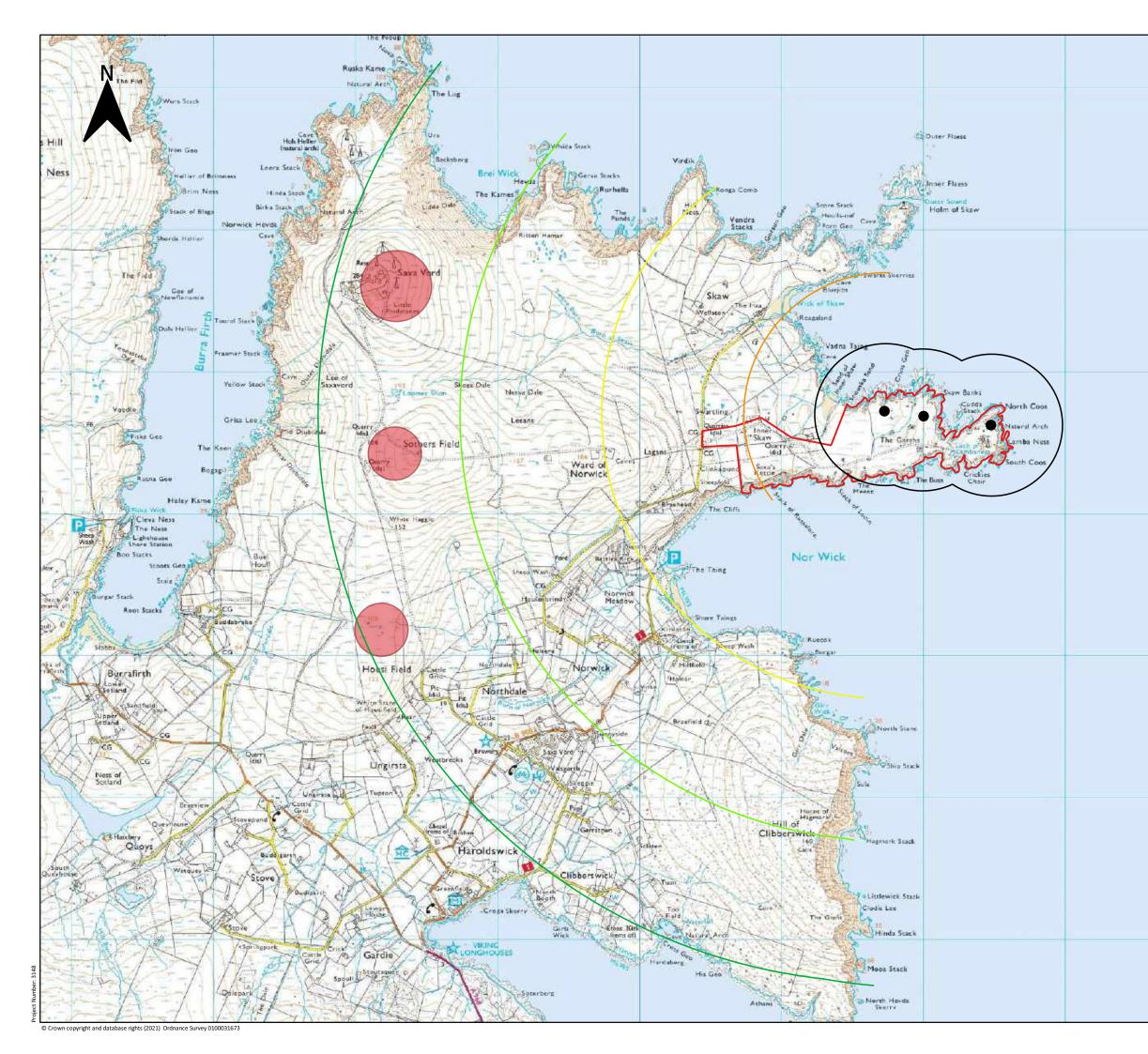


	КЕҮ			
	Arctic skua territory centre			
	•	1 pair 2018 and 192	2 pair 2020	
	•	2018		
	•	2018 & 2019		
	<b>♦</b>	2019		
	•	2020		
	Spacepo	ort design layout		
		Infrastructure/build	ling	
	$\boxtimes$	Fenced launch pad	area	
		Road		
		Construction comp	ound	
		Temporary construc	ction compound	
os		Track to wildlife hid	e	
		Wildlife hide		
ch	•	Launch pad		
		- Fence		
ess		Proposed Project Site Boundary		
os				
	0	200	400 m	
		Scale 1:15,000 @ A3		
	$\mathcal{O}$			
	SAXAVORD			
	UK	Saxa Vord Spaceport		
	Assessment of Environmental Effects			
		Breeding arctic sk		
	Date: 16/11/2021	Drawn by: KM Checked by:	Version	
	10/11/2021	K.M.	P.C. Rev. 6	



Chapter 5 SaxaVord Spaceport Drawing 5.21 Breeding Great Skua within EZI



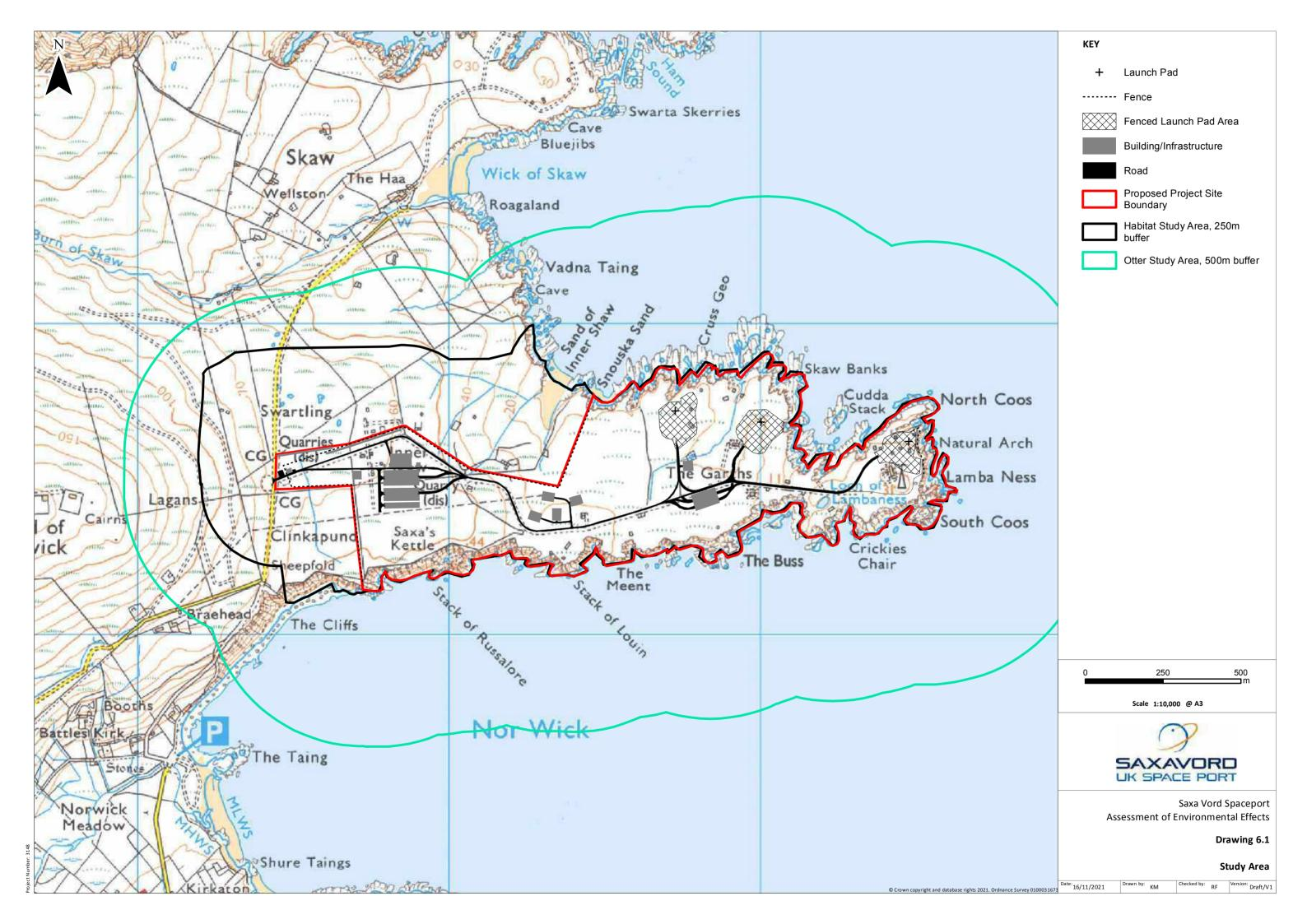






# Chapter 6 SaxaVord Spaceport Drawing 6.1 Ecology Study Area

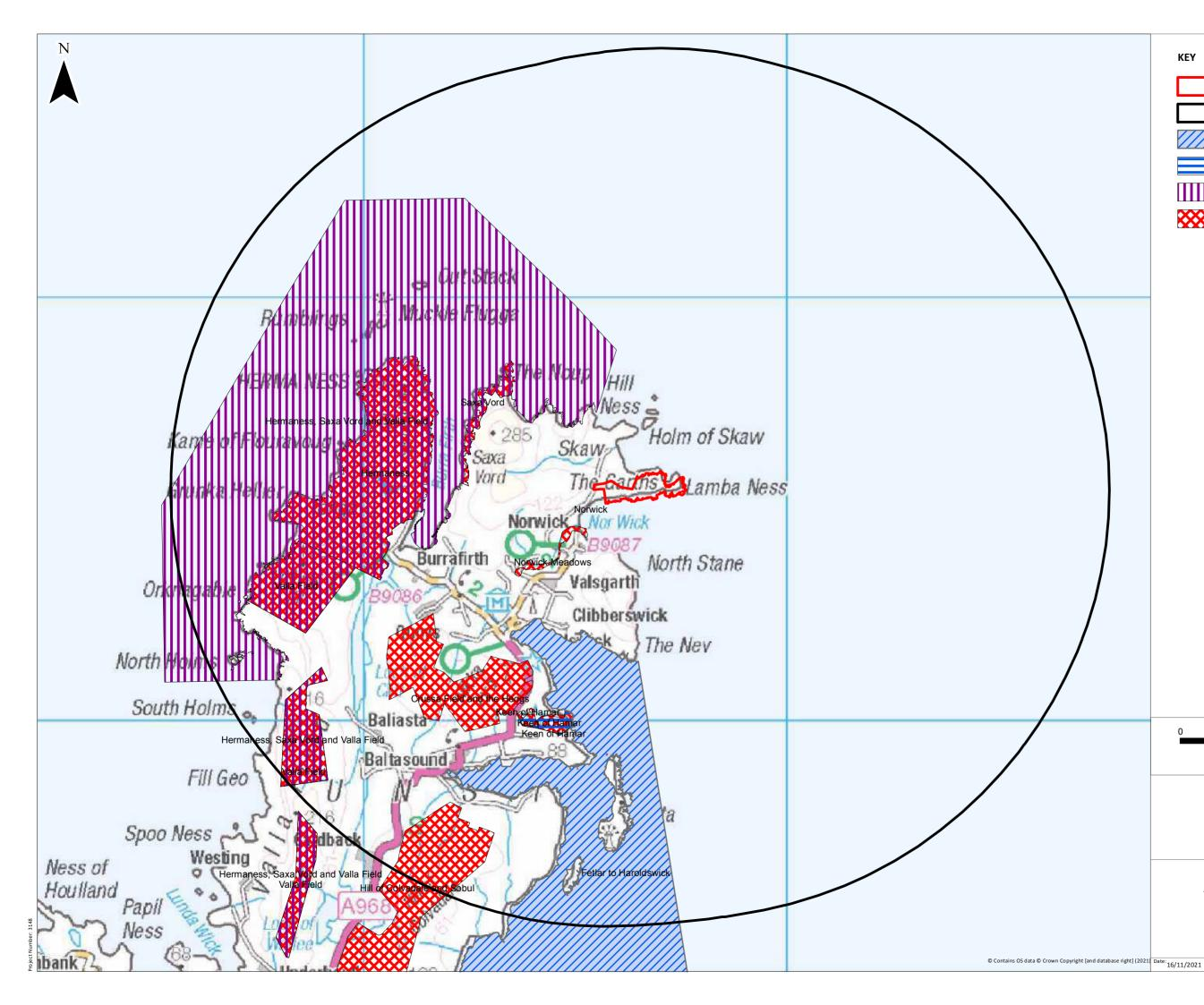






# Chapter 6 SaxaVord Spaceport Drawing 6.2 Designated Sites





#### KEY



Proposed Project Boundary

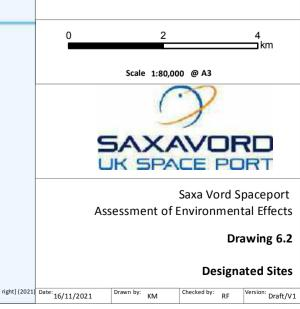
10km buffer

Marine Protected Area

Special Areas of Conservation

Special Protection Areas

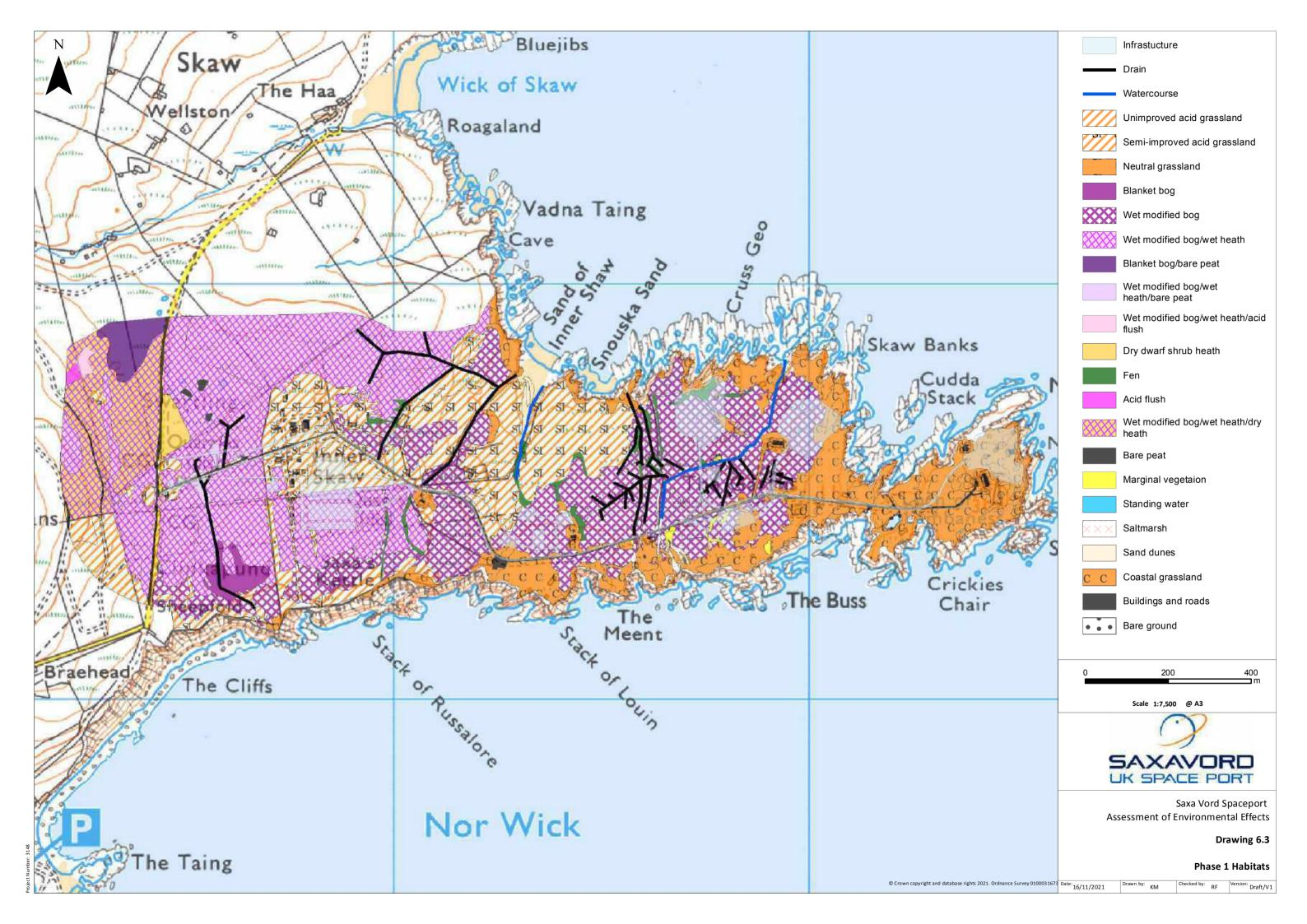
Sites of Special Scientific Interest





## Chapter 6 SaxaVord Spaceport Drawing 6.3 Phase 1 Habitat Study Area







# Chapter 6 SaxaVord Spaceport Drawing 6.4 NVC Habitat Study Area





	КЕҮ	
		Infrastucture
		Unimproved acid grassland, U5, U6
	SI	Semi-improved acid grassland, U4
	SI	Neutral grassland, MG10
		Blanket bog, M2b, M18
	****	Wet modified bog, M25, M3x
		Wet modified bog/wet heath, M15
		Blanket bog/bare peat, M19/M3
		Wet modified bog/wet heath/bare peat, M15d/M3
		Wet modified bog/wet heath/acid flush, M15d/M6
		Dry dwarf shrub heath, H10
200 N		Fen, Mxd
8 m		Acid flush, M6
MC10b		Wet modified bog/wet heath/dry heath, M15d/H10b
G11 Building MC10b		Bare peat, M3
MC10b MC10a <sub>MC10b</sub> MC10a <sub>MC10b</sub>		Marginal vegetaion, S19, A24, A22
代课程		Standing water
AB.	$\hat{\mathbf{x}}$	Saltmarsh, SM16
and a		Sand dunes, SD4, SD8
es	C C	Coastal grassland, MC8, MC10, MG11
		Buildings and roads
		Bare ground
	0	200 400
		Scale 1:7,500 @ A3
		S
		SAXAVORD
	Ass	Saxa Vord Spaceport sessment of Environmental Effects
		Drawing 6.4
Ordennes Communications	Data	NVC
I. Ordnance Survey 0100031673	<sup>Date:</sup> 16/11/2021	Drawn by: KM Checked by: RF Version: Draft/V1



Chapter 6 SaxaVord Spaceport Drawing 6.5 Potential Ground Water Dependant Terrestrial Ecosystems



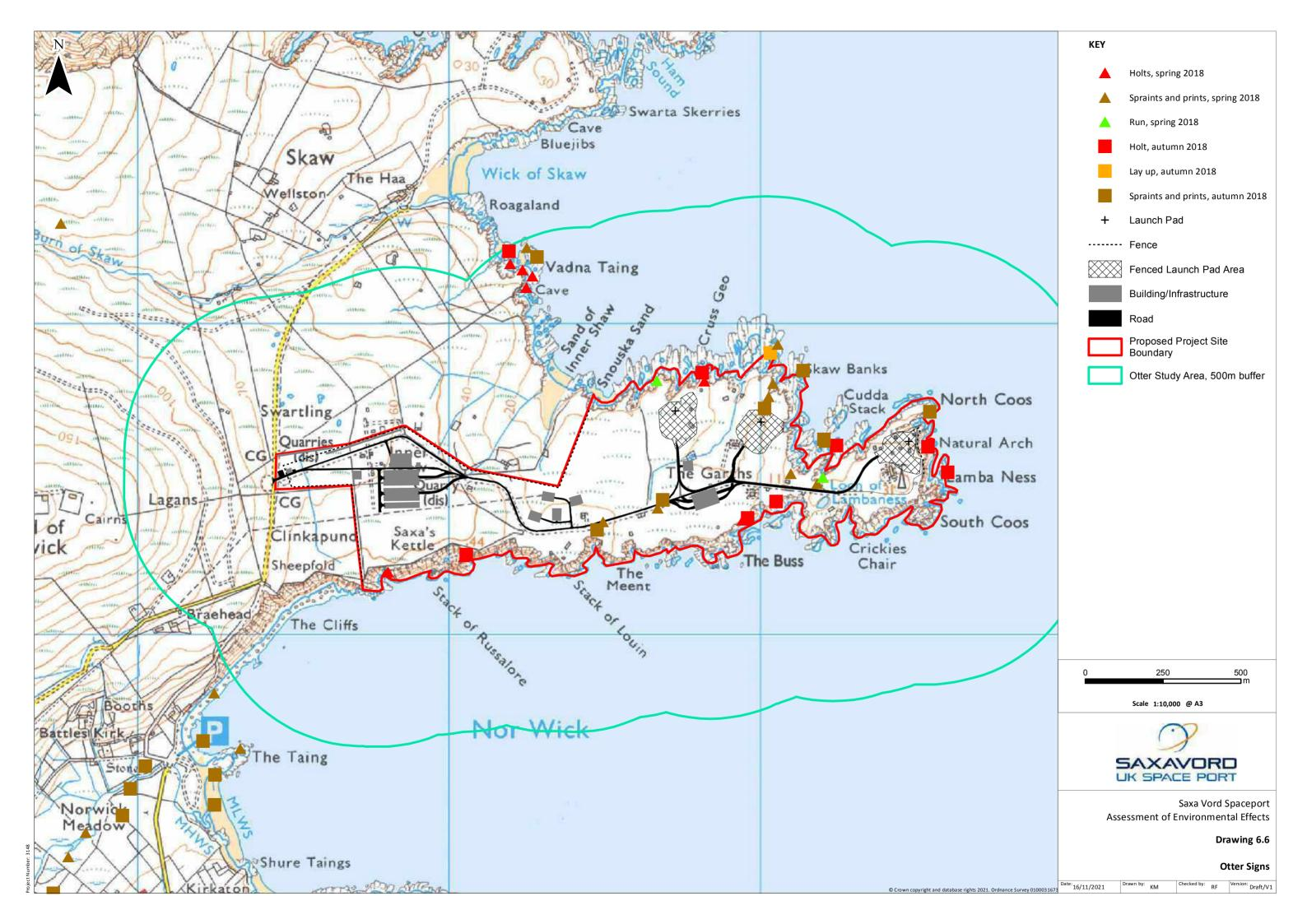


es	KEY	Infrastucture Potentially high GW Potentially moderat Not a GWDTE	
	0	200	400 m
	As	sessment of Environ	PORT ord Spaceport mental Effects Drawing 6.5 ential GWDTE
L. Ordnance Survey 0100031673	Date: 16/11/2021	Drawn by: KM Checked by:	RF Version: Draft/V1



# Chapter 6 SaxaVord Spaceport Drawing 6.6 Otter Signs 2018

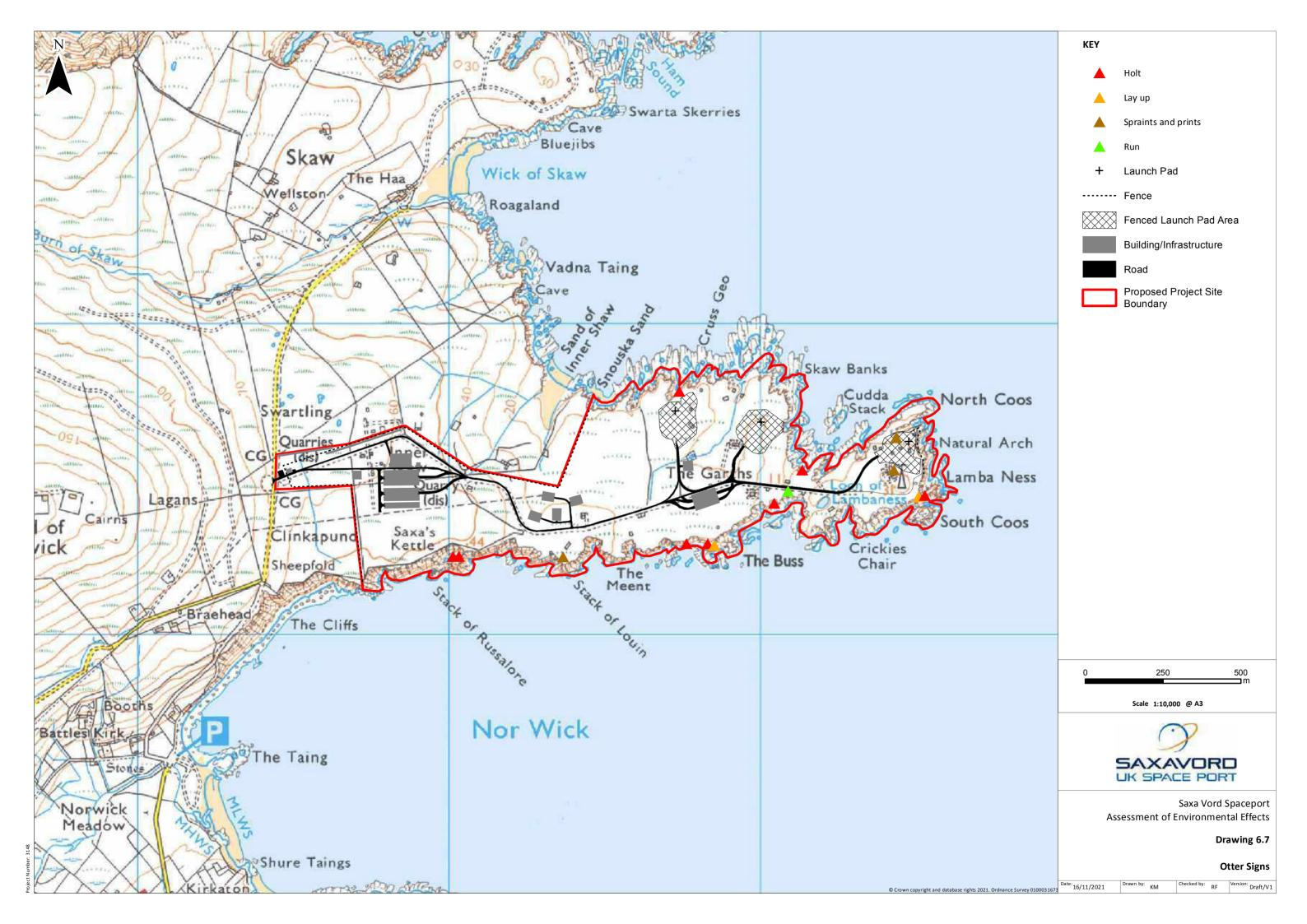






# Chapter 6 SaxaVord Spaceport Drawing 6.7 Otter Signs 2020

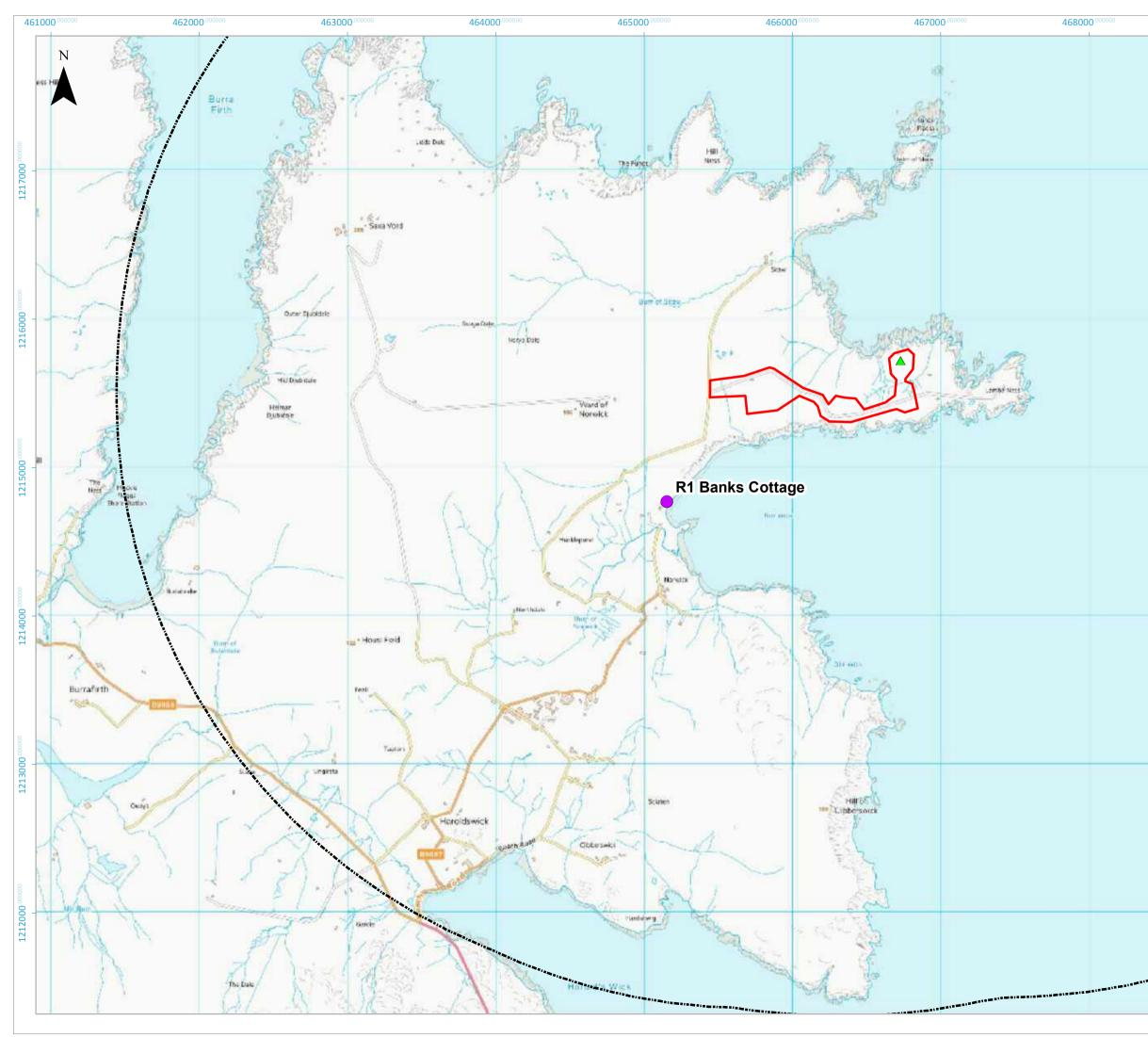






## Chapter 7 Drawing 7.1 Launch Pad 1 Receptor Location and Study Area



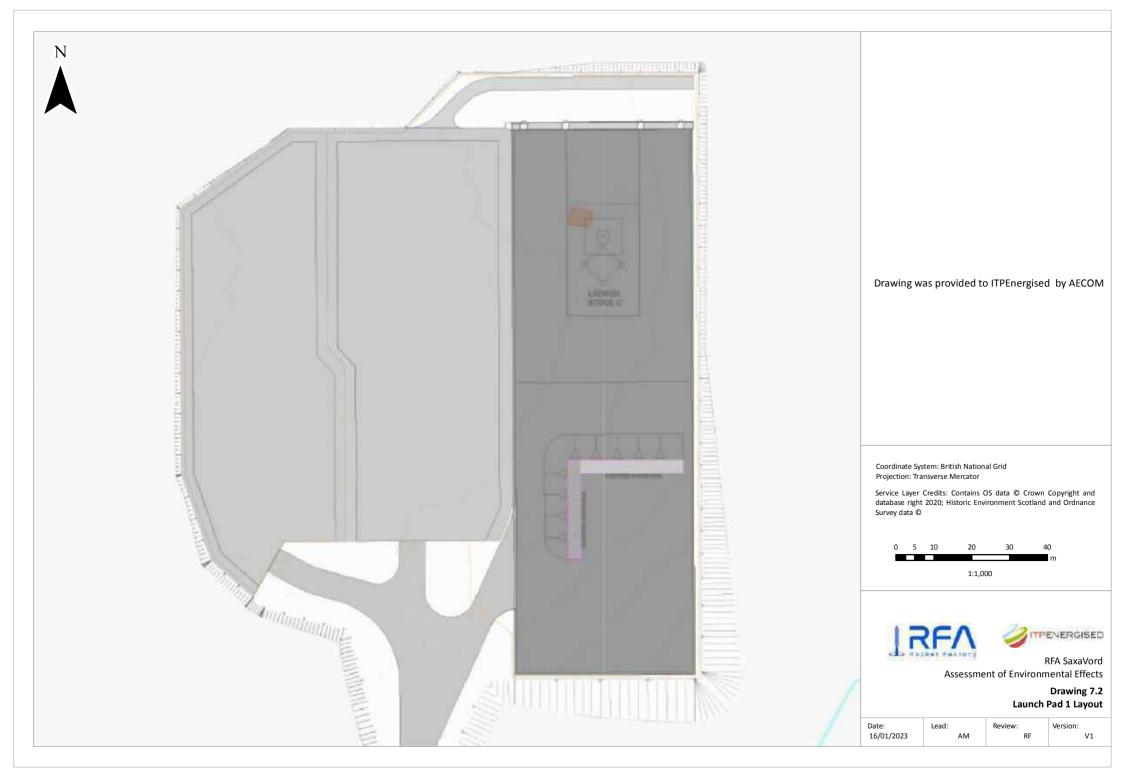






#### Chapter 7 Drawing 7.2 Launch Pad 1 Proposed Layout

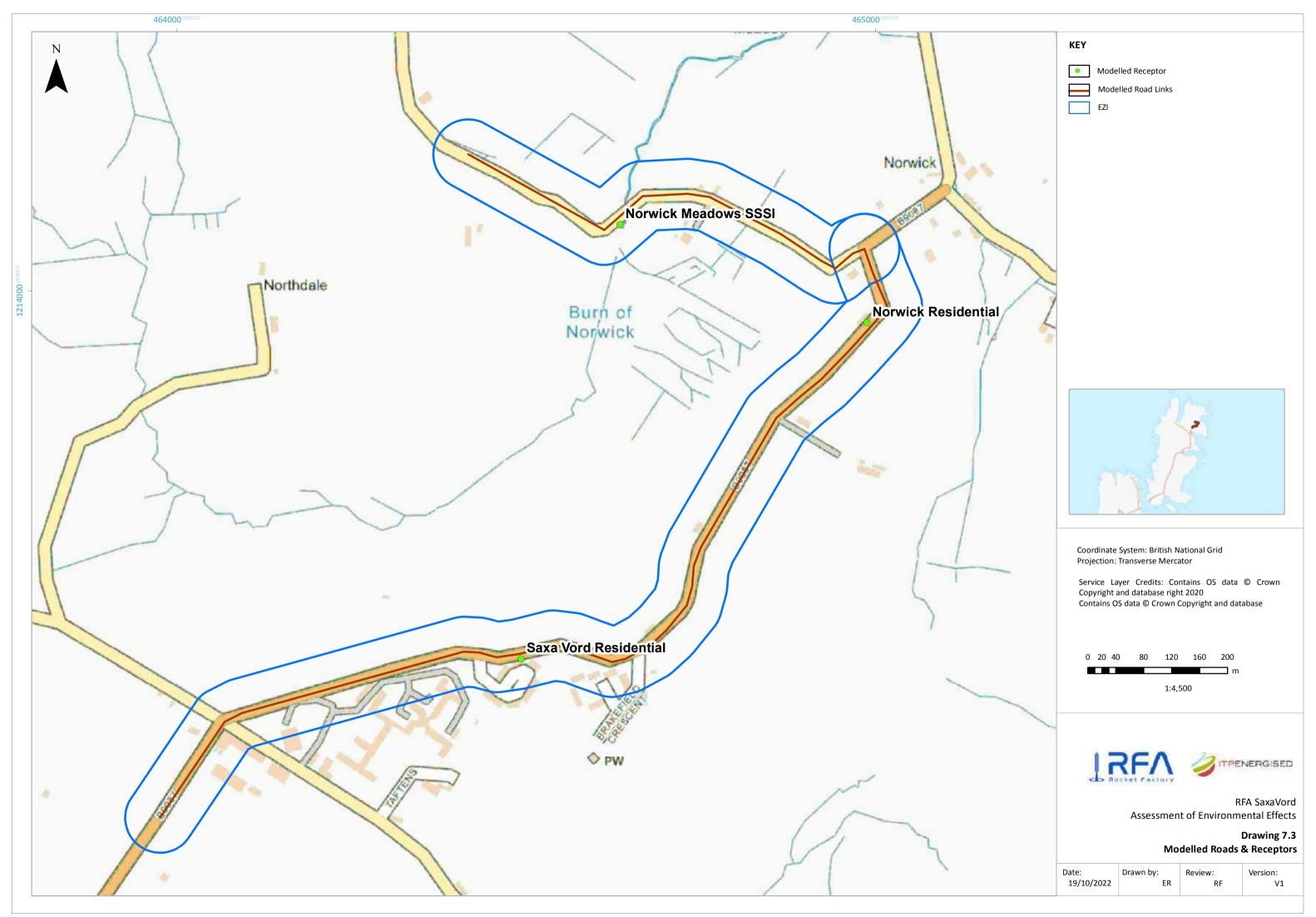






## Chapter 7 Drawing 7.3 Modelled Roads and Receptors

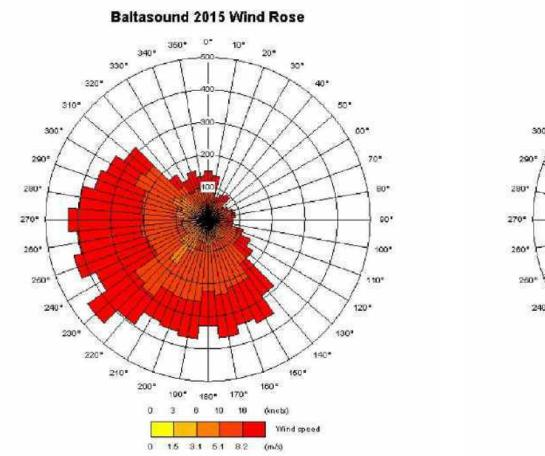


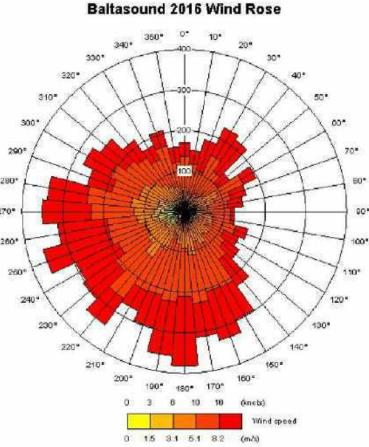




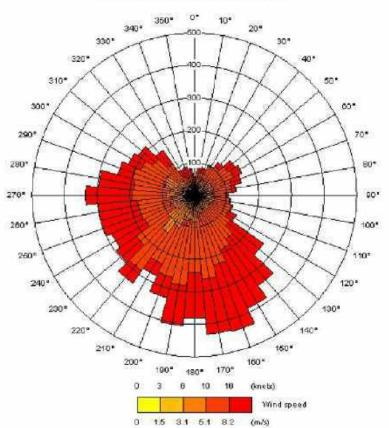
## Chapter 7 Drawing 7.4 Hourly Meteorological Data 2015-2019

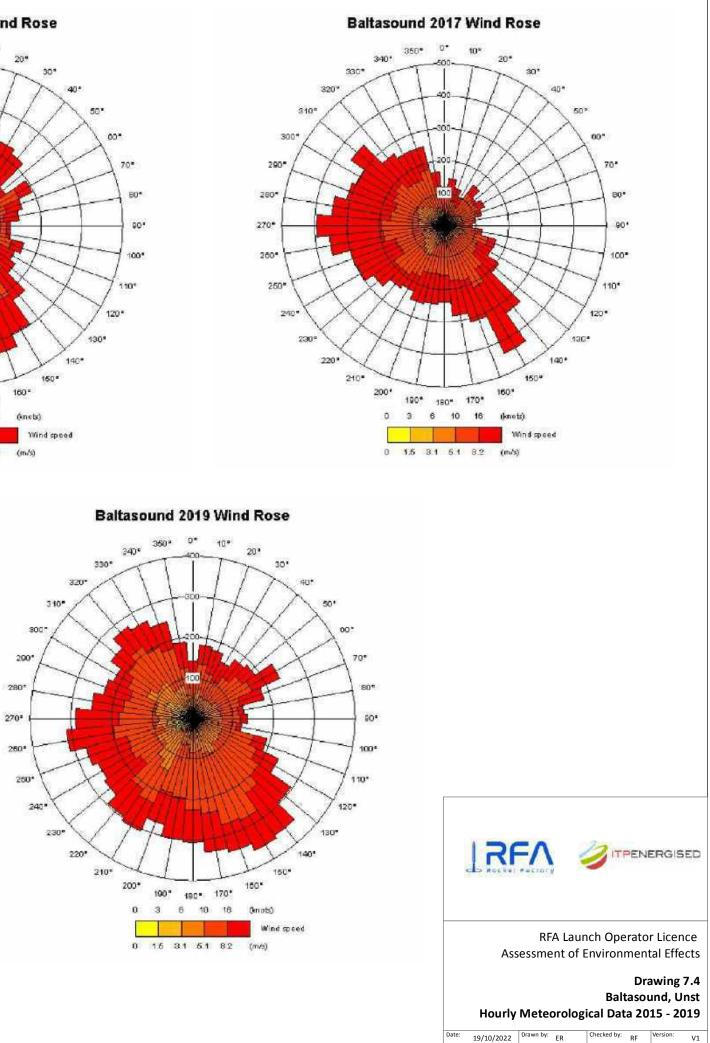








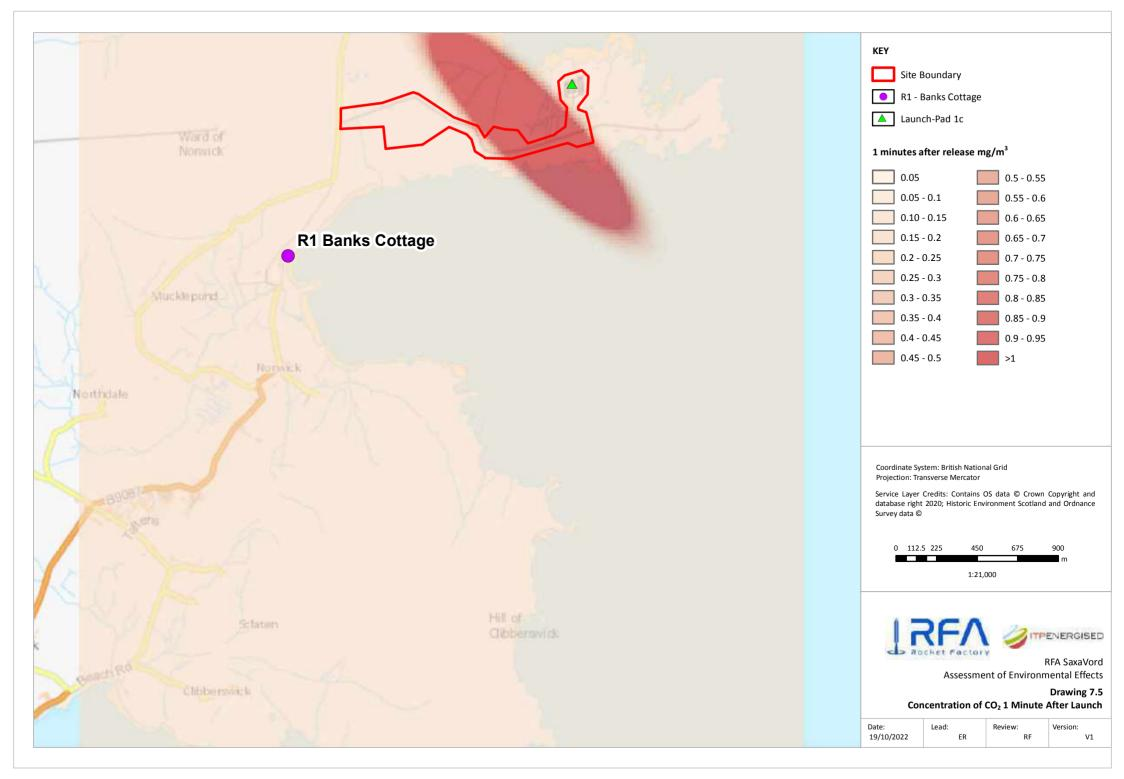






# Chapter 7 Drawing 7.5 CO Contours 1 Minute after Launch

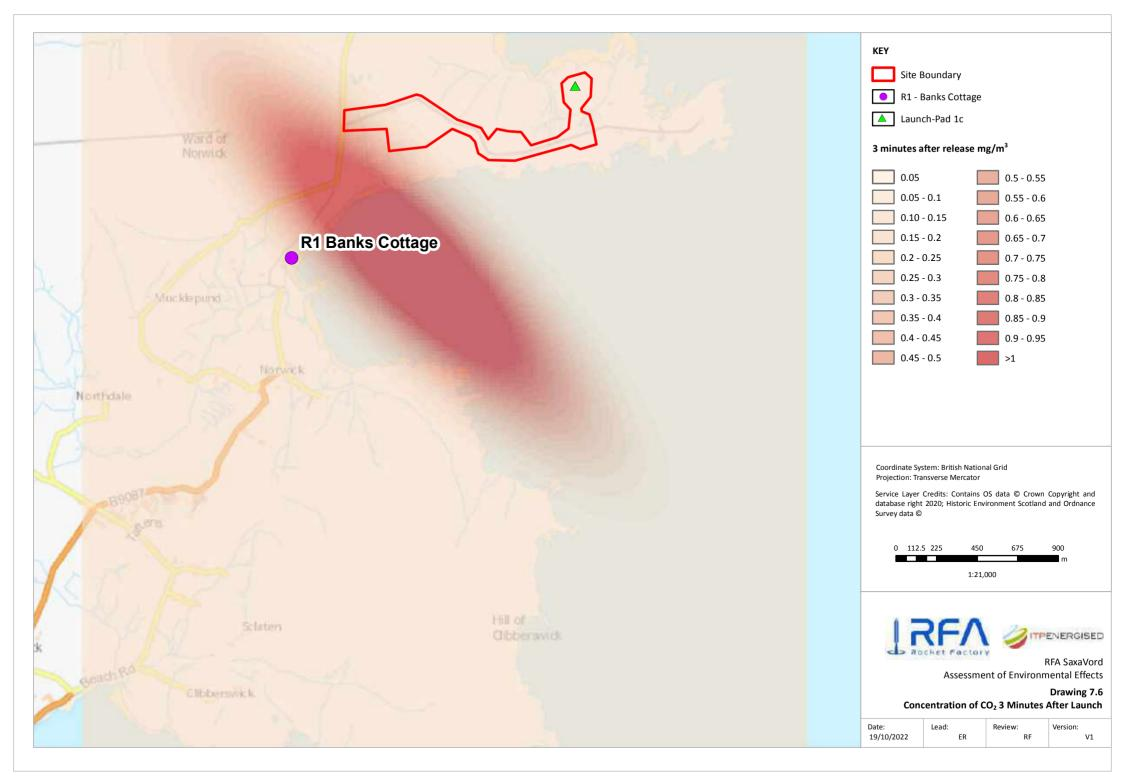






## Chapter 7 Drawing 7.6 CO Contours 3 Minutes after Launch

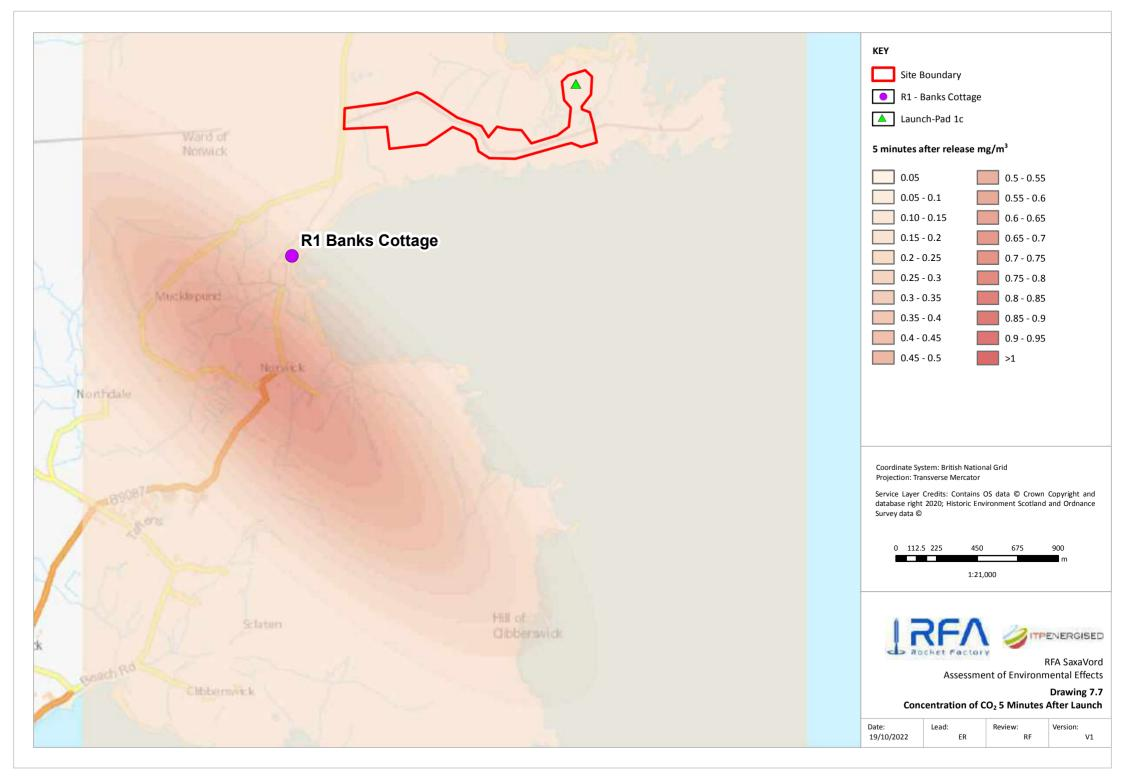






## Chapter 7 Drawing 7.7 CO Contours 5 Minutes after Launch

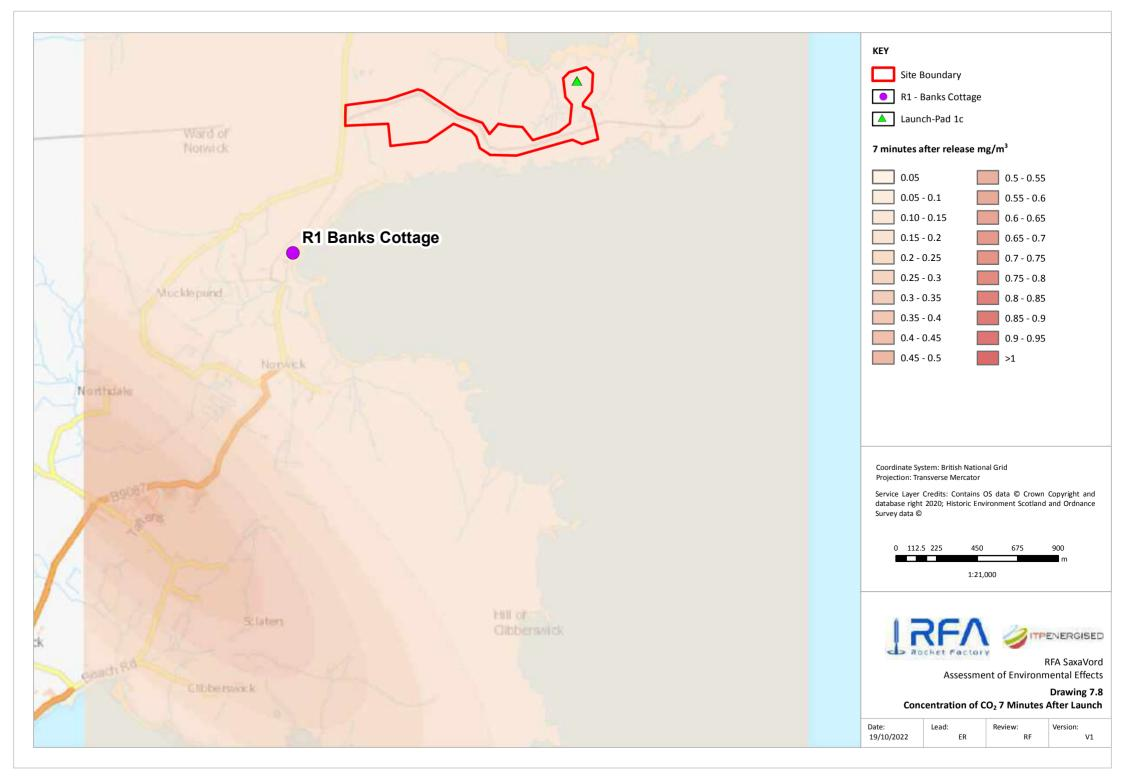






## Chapter 7 Drawing 7.8 CO Contours 7 Minutes after Launch

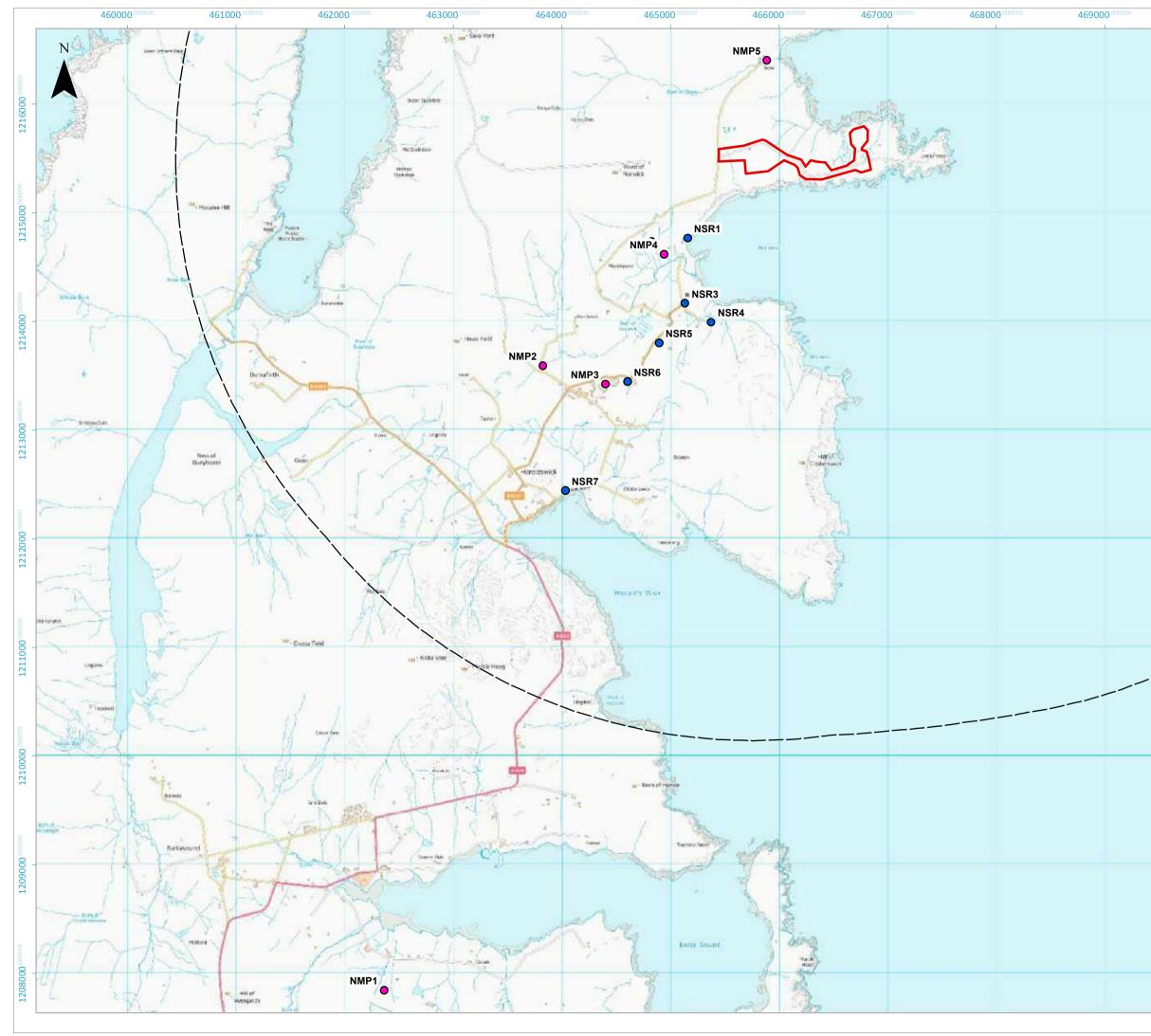






#### Chapter 8 Drawing 8.1 Noise Study Area and Noise Sensitive Receptors



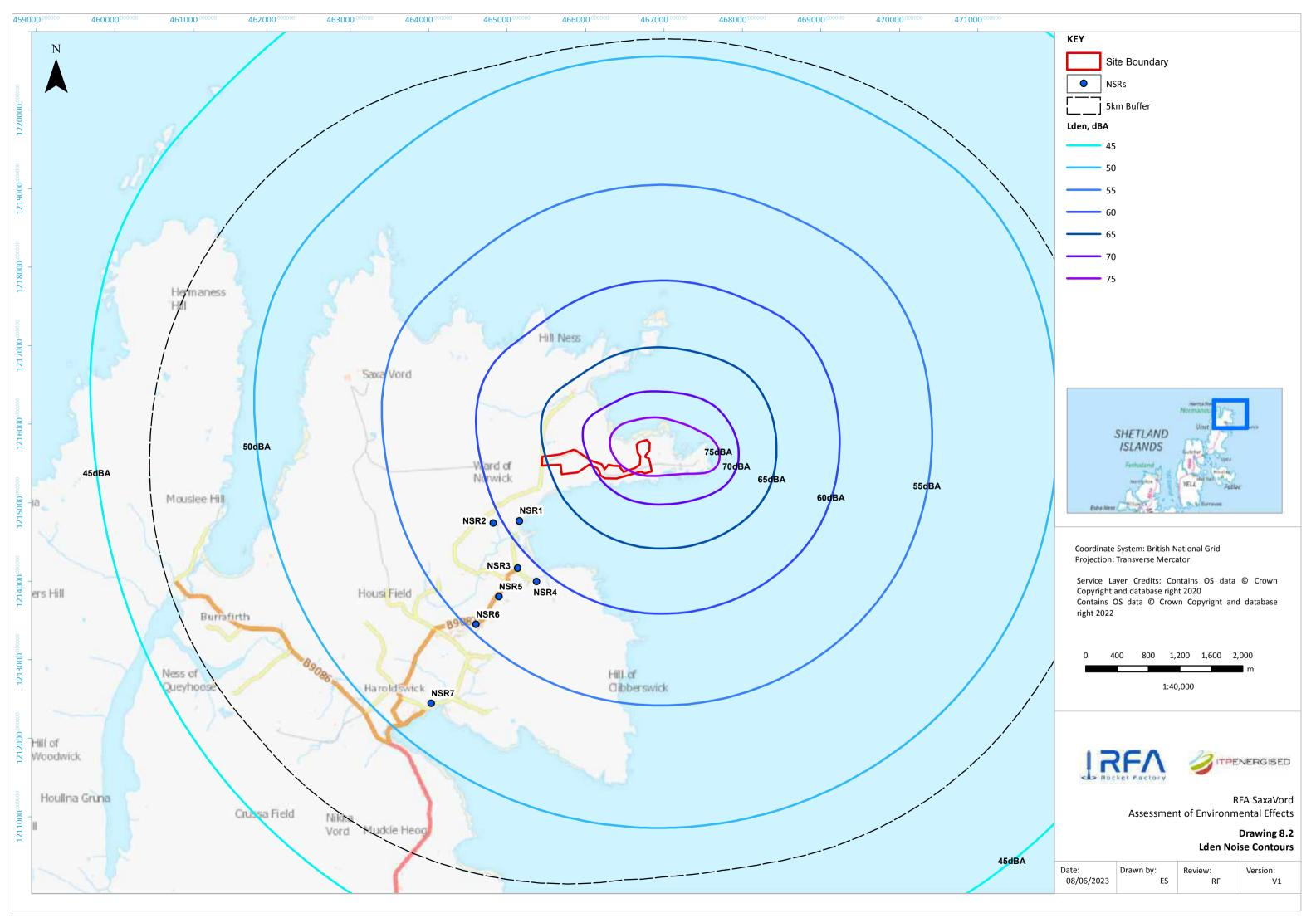


KEY Site Boundary Skm Study Area NSRs NMPs NMPs
SHETLAND ISLANDS Fetnalated Northighes Extra Ness
 Coordinate System: British National Grid Projection: Transverse Mercator Service Layer Credits: Contains OS data © Crown Copyright and database right 2022
 0 260 520 780 1,040 1,300 m 1:33,000
RFA SaxaVord Assessment of Environmental Effects Drawing 8.1 Noise Study Area and Noise Sensitive Receptors
Date:Drawn by:Review:Version:08/06/2023ESRFV1



## Chapter 8 Drawing 8.2 Lden Noise Contours

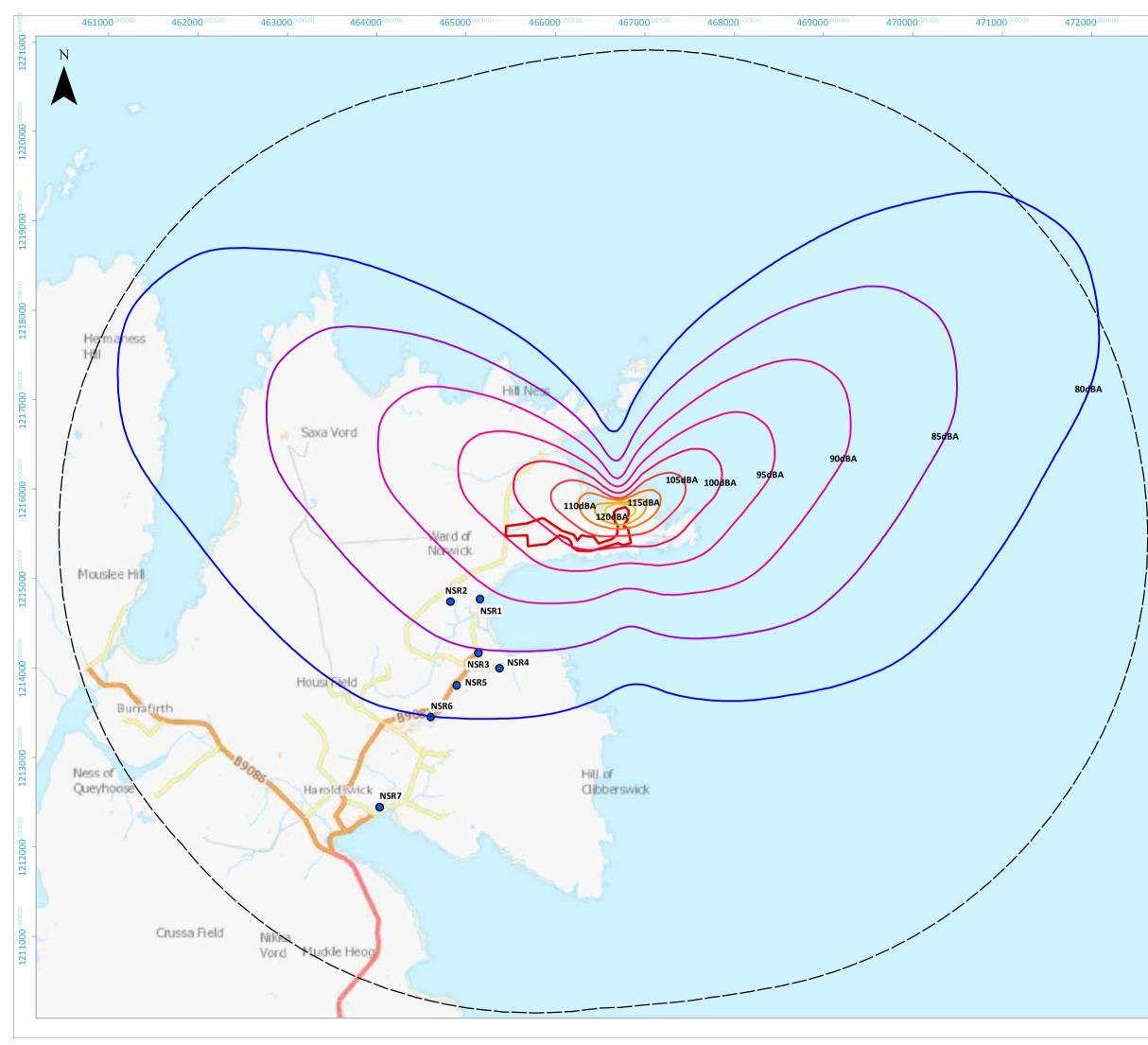


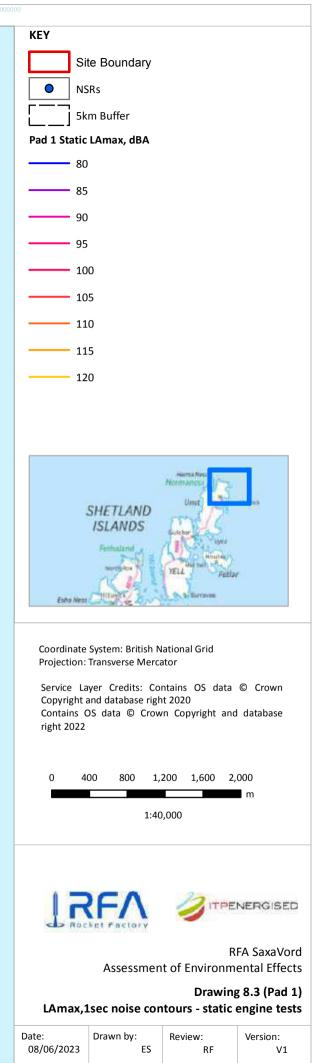




Chapter 8 Drawing 8.3 LAmax 1 second Noise Contours, Static Engine Tests



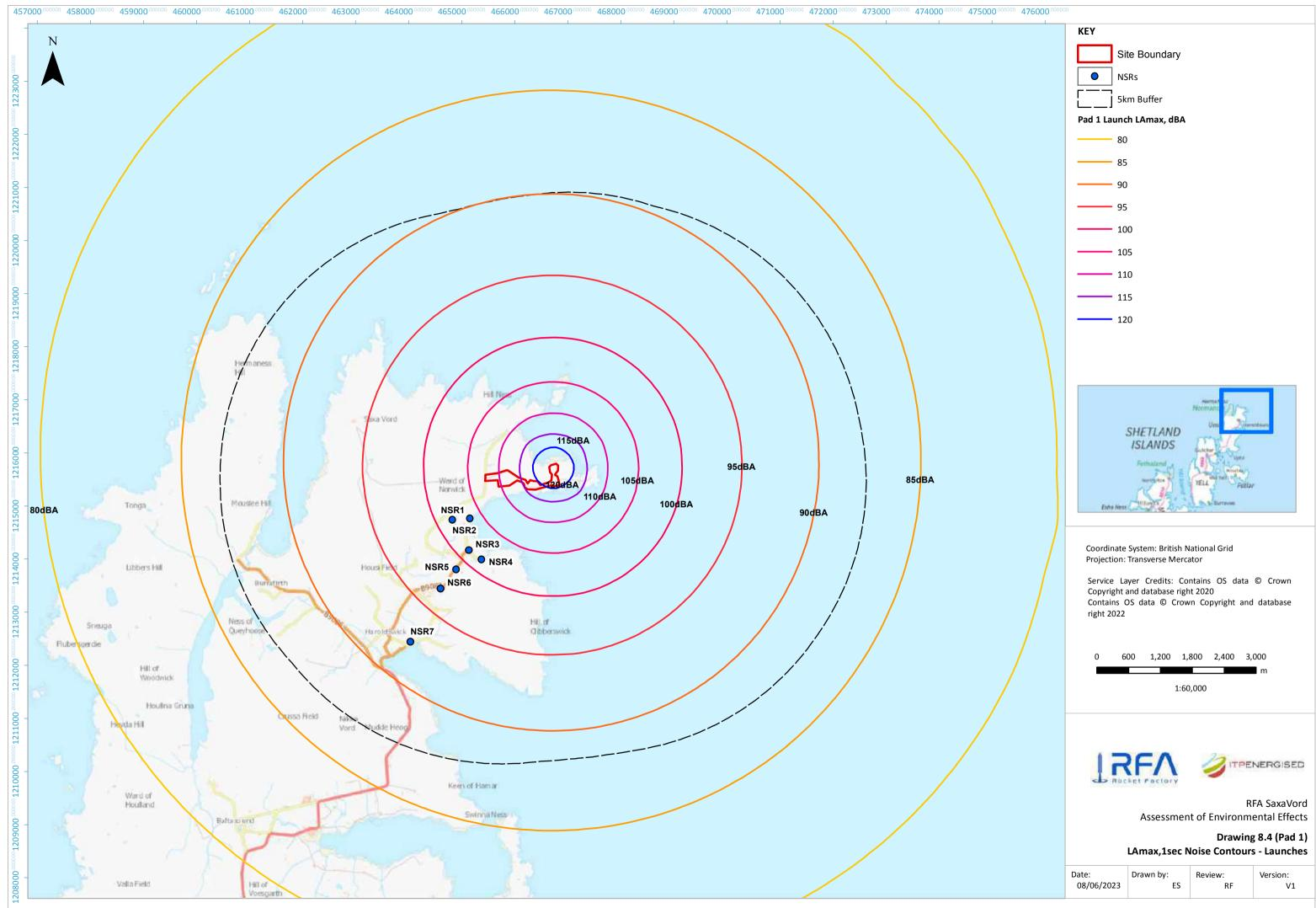






## Chapter 8 Drawing 8.4 LAmax 1 second Noise Contours, Launches





Project Number: 5651

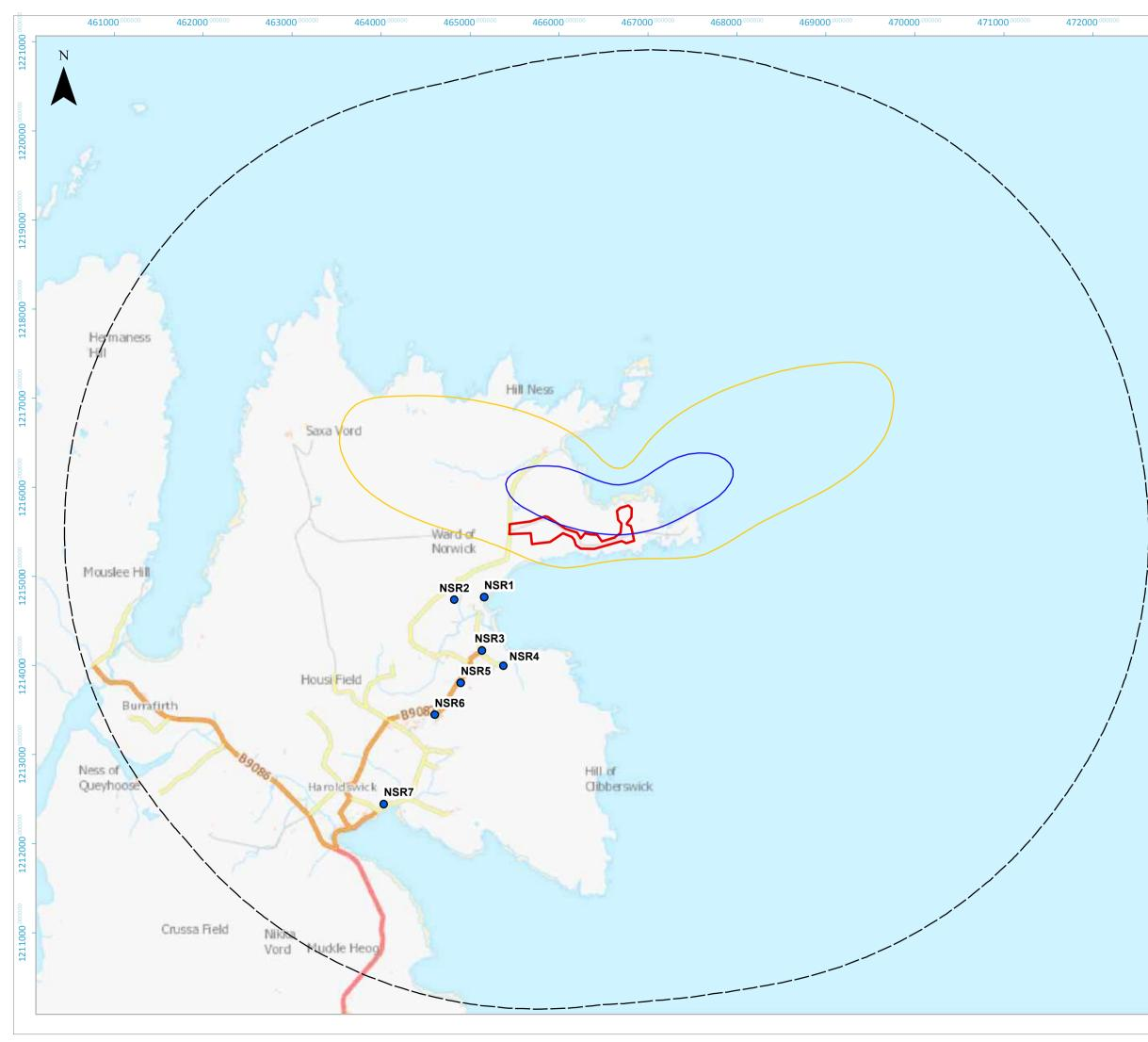
0	600	1,200	1,800	2,400	3,000
					m

Date:	Drawn by:	Review:	Version:
08/06/2023	ES	RF	V1



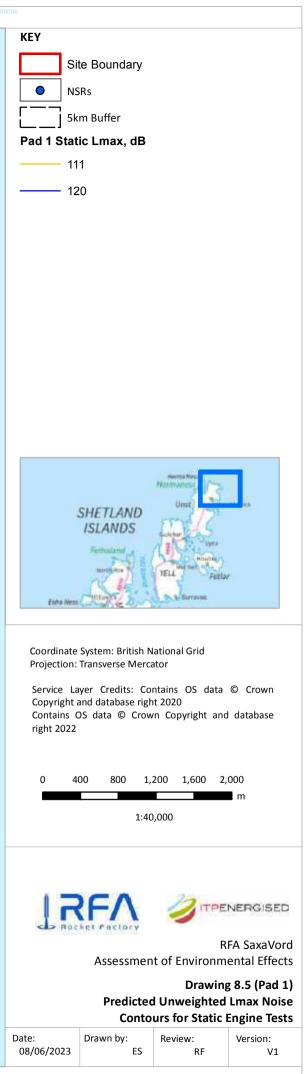
Chapter 8 Drawing 8.5 Predicted Unweighted LAmax Noise – Static Engine Tests





Project Number: 5651

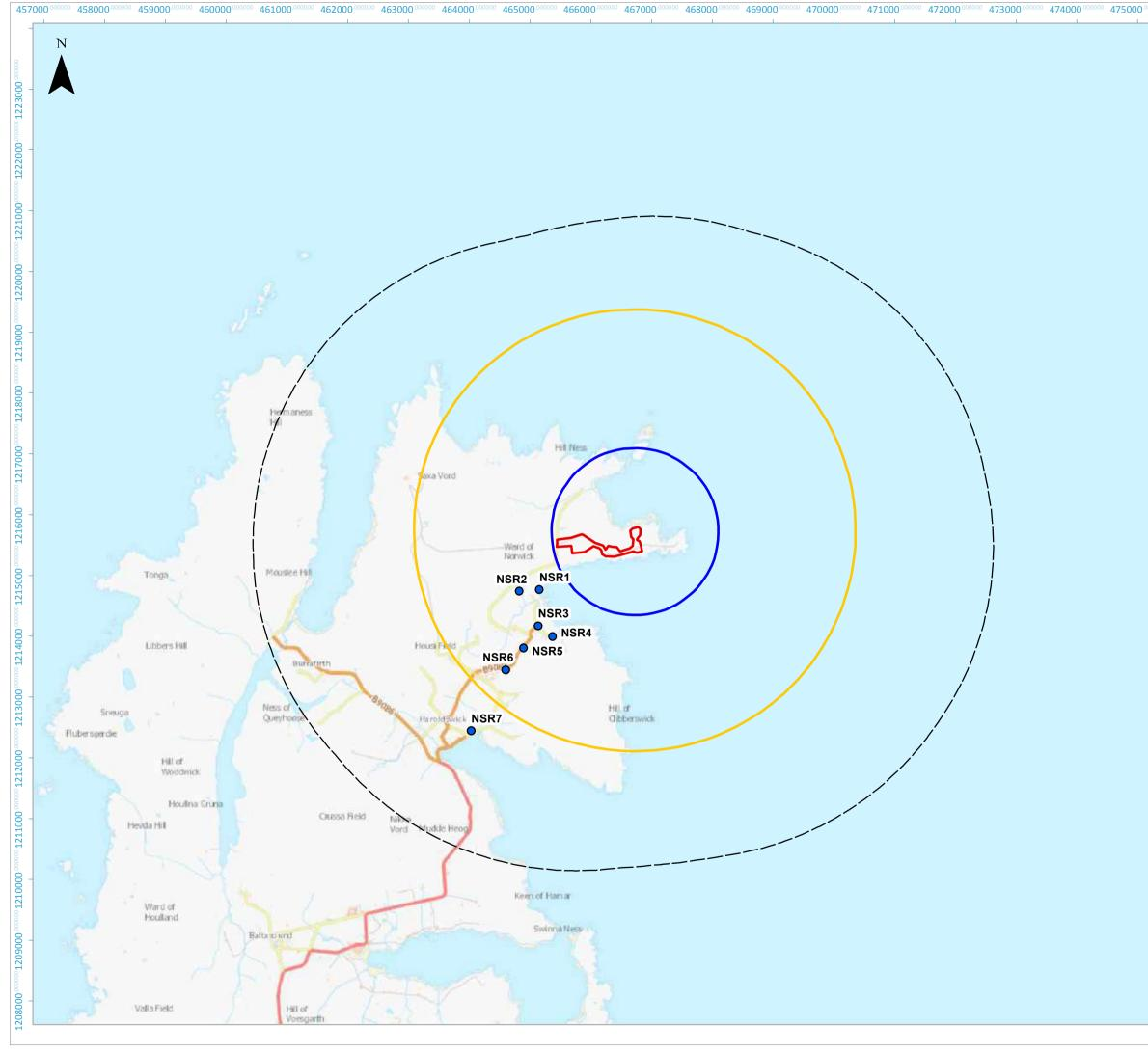






Chapter 8 Drawing 8.6 Predicted Unweighted LAmax Noise -Launches





<sup>0000</sup> 476000 <sup>.0000</sup>					
	KEY				
	Sit	e Boundary			
	NS	Rs			
	5k	m Buffer			
	Pad 1 Lau	nch Lmax, dB	A		
	11	1			
	12	0			
			wentst ur		
			Harmania J.J		
	4	SHETLAND ISLANDS	male		
	Fethaland				
		NorthRea	YELL Petto		
	Estra Ness	and the	S. S. Serrosse		
	Coordinate System: British National Grid				
	Projection: Transverse Mercator				
	Service Layer Credits: Contains OS data © Crown Copyright and database right 2020				
	Contains OS data © Crown Copyright and database right 2022				
	0 60	00 1,200 1,8	300 2,400 3,	000	
	m m				
	1:60,000				
	12	PFΛ		NERGISED	
	A Roc	ket Factory			
	RFA SaxaVord Assessment of Environmental Effects				
	Drawing 8.6 (Pad 1)				
	Predicted Unweighted Lmax Noise Contours for Launch Events				
	Date:	Drawn by:	Review:	Version:	
	08/06/2023	ES	RF	V1	

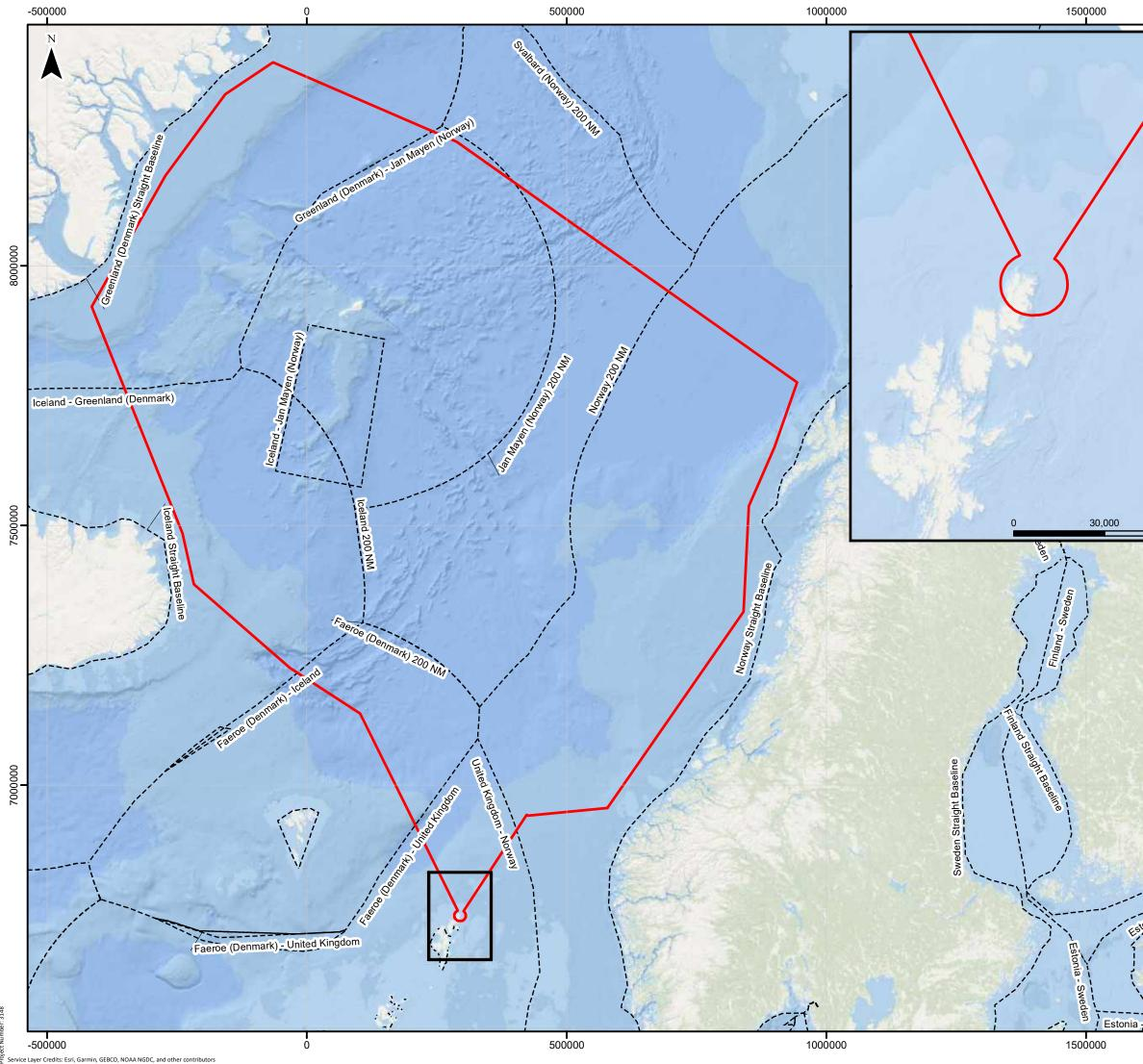


## Chapter 9 -



Chapter 10 Drawing 10.1 North Atlantic Environmental Zone of Influence



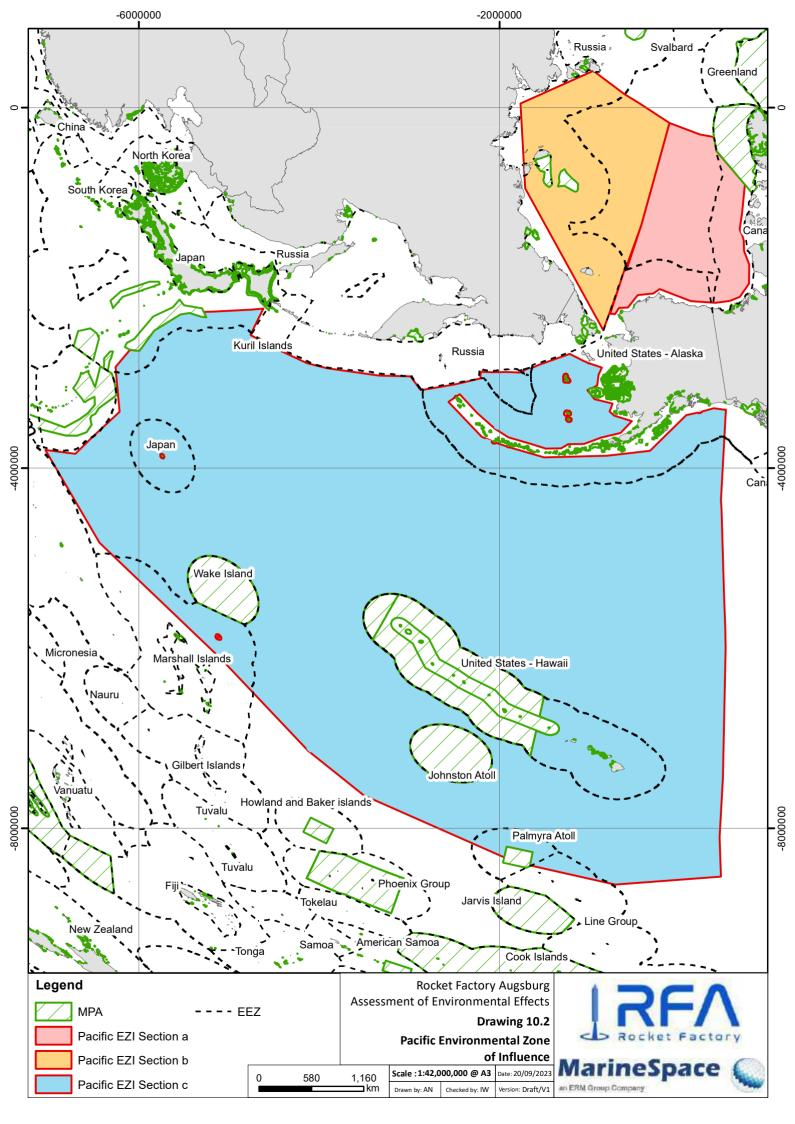


	Legen	d			
	No			ronmental Zor	ne
	Ef	EZ bound	laries		
100					
- 10 B					
-					
- C					
1.4.4					
785.00					
1.1					
1. A.					
60,000					
m					
B.F.					
and the					
a hard					
My Star					
A CONTRACT					
1.					
	0	17(	0,000	340,000	
C.		170	.,	m	
- A. 32		Scale 1	:7,000,000	@ A3	
1	100		Mari	nofease	6
	Rochet	Factory	memory	neSpace	1
ona Finland		nasatiit II			
0	A	ssessmen		: Factory Augs ironmental Eff	
HANDING THE				Drawing	
n. Fr		Nort	h Atlan	tic Environme	
	Data			Zone of Influe	ence
Latvia	Date: 19/09/2023	Drawn by: AN	Check	ed by: IW Version: D	raft/V1



# Chapter 10 Drawing 10.2 Pacific Environmental Zone of Influence

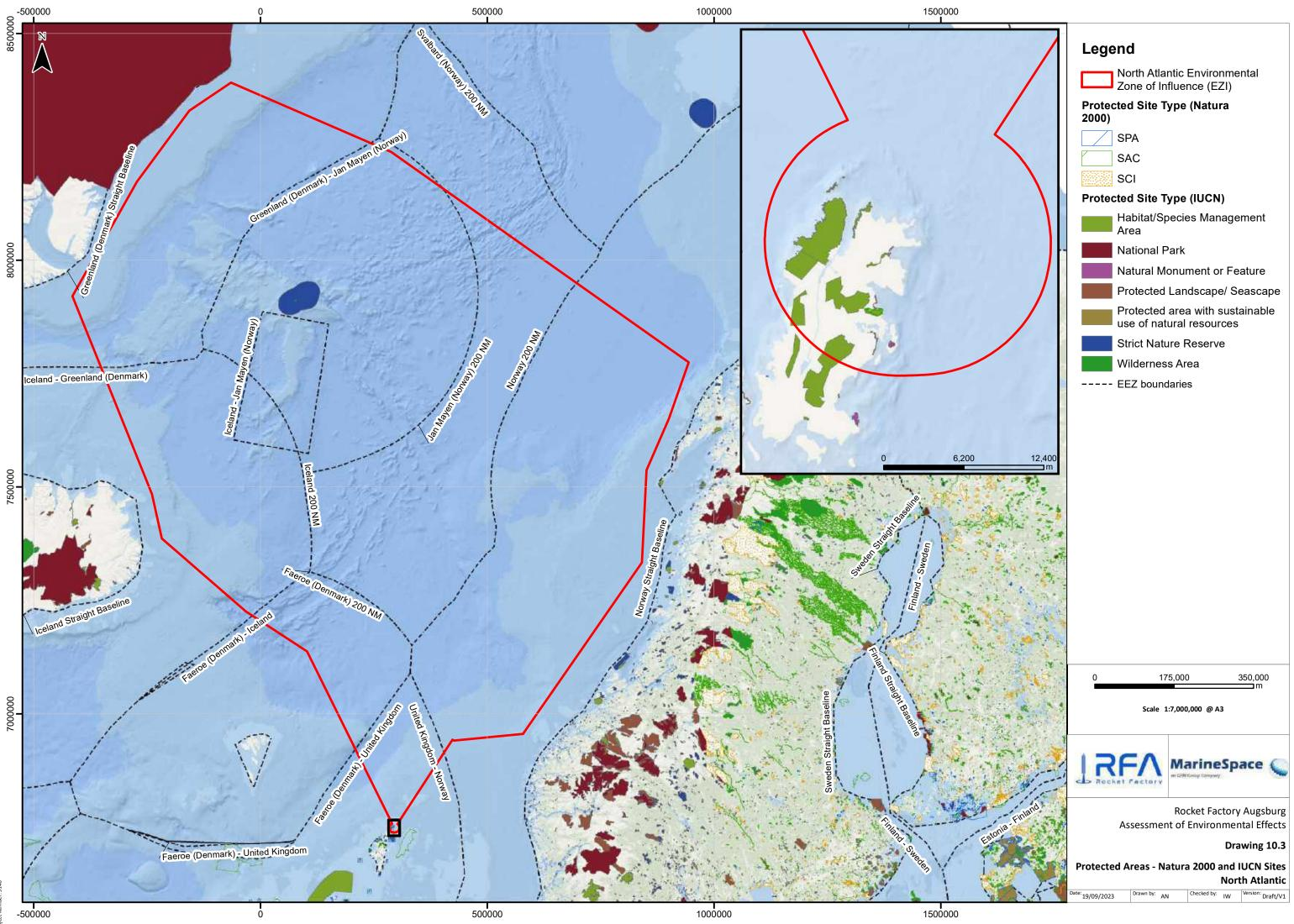






## Chapter 10 Drawing 10.3 North Atlantic Protected Areas

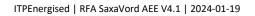


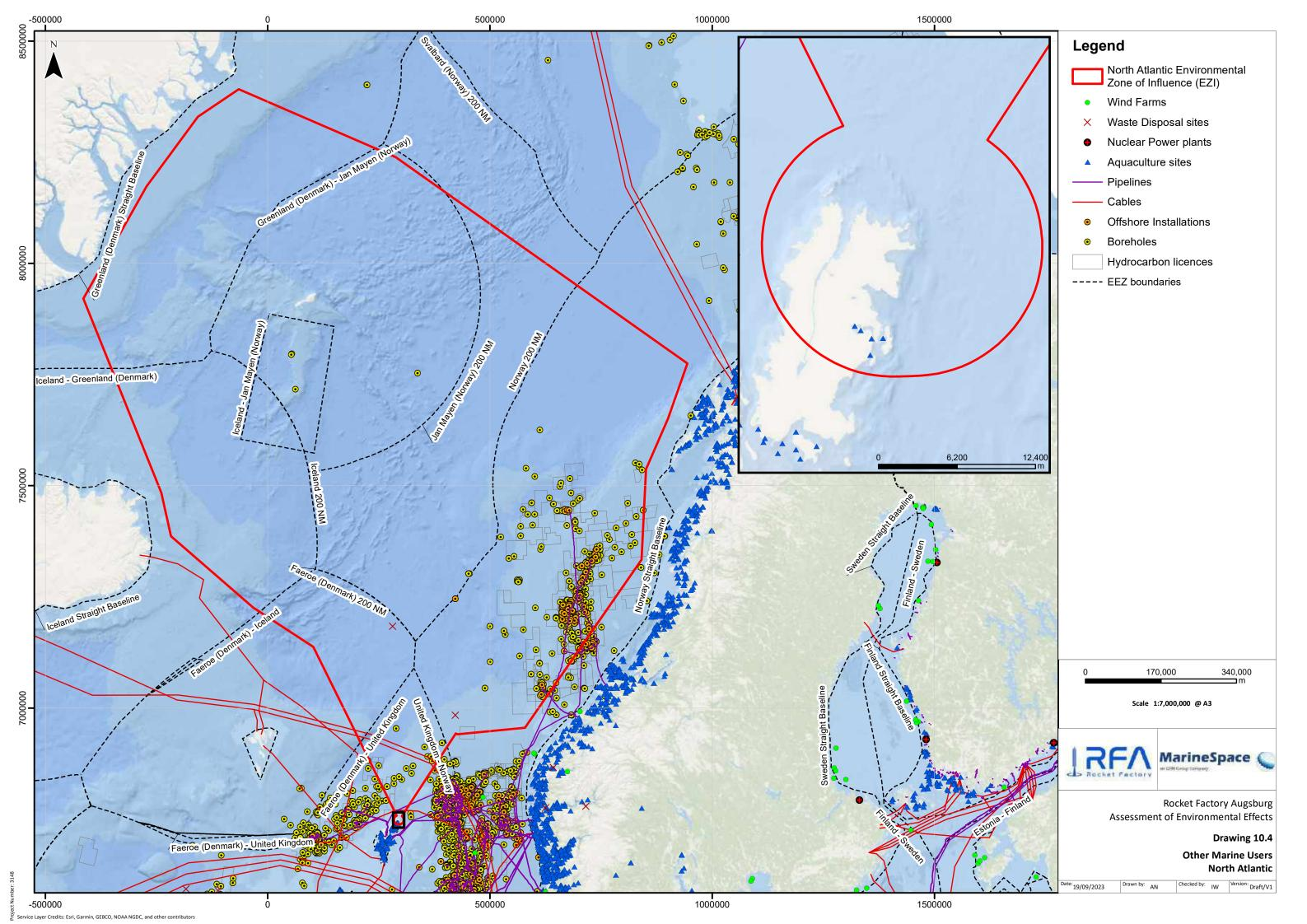


မို စို့ Service Layer Credits: Esri, Garmin, GEBCO, NOAA NGDC, and other contributo



## **Chapter 10 Drawing 10.4 North Atlantic Other Marine Users**

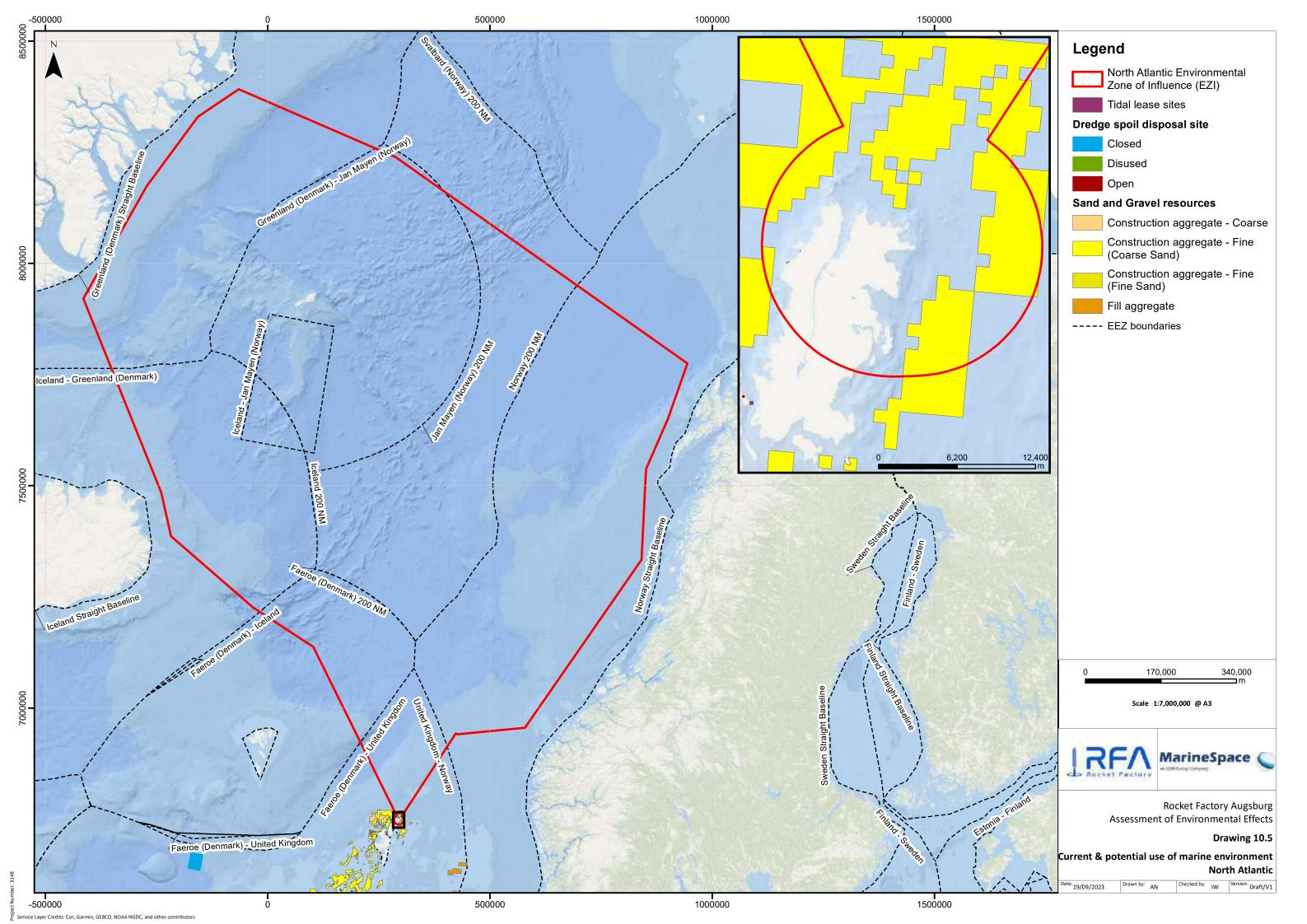






### Chapter 10 Drawing 10.5 North Atlantic Current and Potential Use of Marine Environment

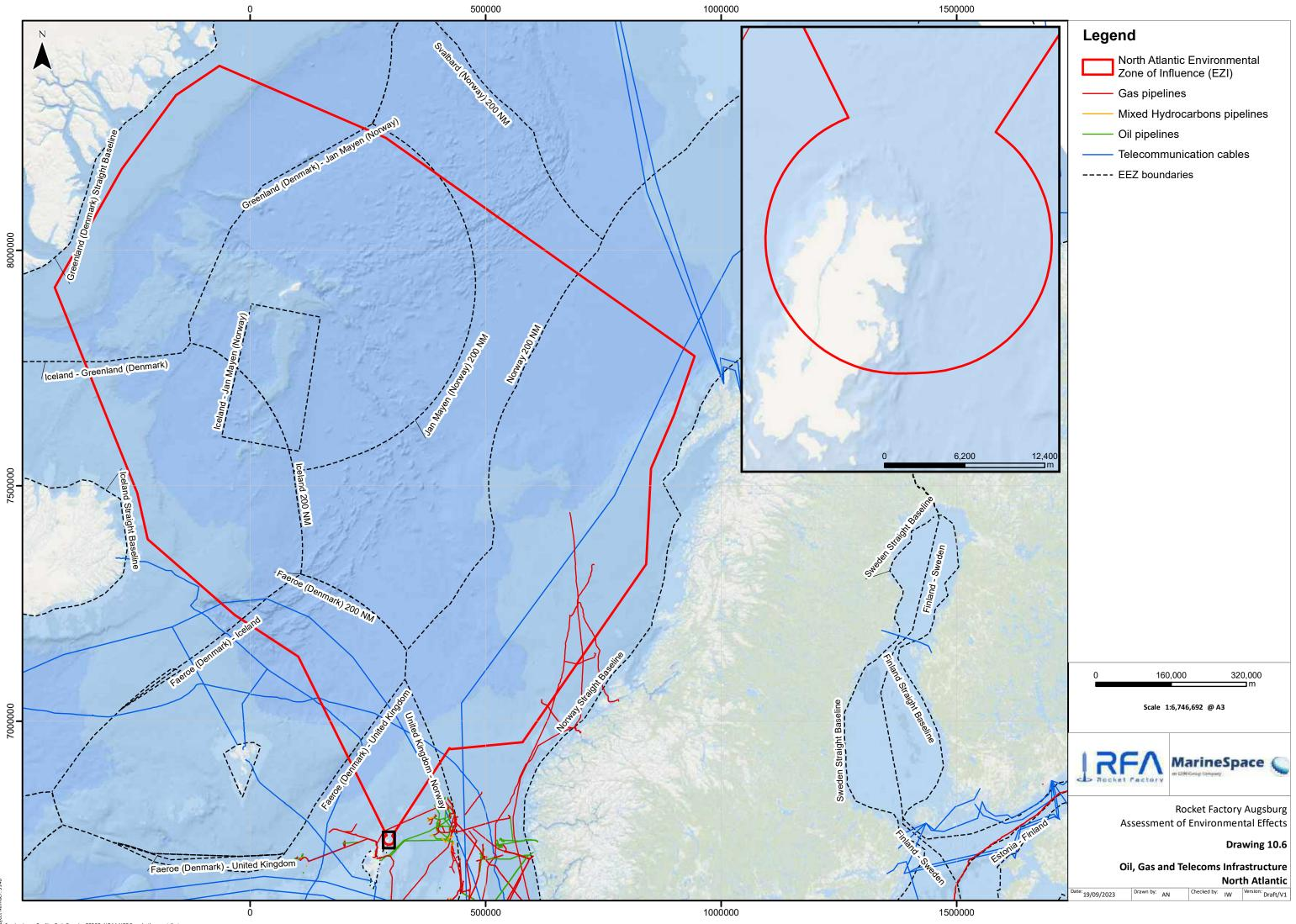






Chapter 10 Drawing 10.6 North Atlantic Oil and Gas Telecoms Infrastructure







Chapter 11 -

